## Solar in Stearns County

Vegetation requirements & Management

Heidi Winskowski, Environmental Services Department Ryan Rothstein & Jason Selvog, Stearns Soil and Water Conservation District





#### **HISTORY**

- 2016 Beneficial habitat requirement added to zoning ordinance
- BWSR reviewed/approved plans
- Plans implemented now what??
- 2020 County, SWCD and BWSR discussed long term plan for program
  - Goals to ensure standard is met, in plan preparation, implementation and long term
  - SWCD expertise
  - Funding mechanism (early projects and new projects)



#### COLLABORATION

Environmental Services (ESD)
Soil & Water Conservation District (SWCD)

## Permitting

- Plan submittal (ESD)
- Plan review (SWCD)

## Inspections

- Tracking (ESD)
- Field work (SWCD)

## Follow up

- Share results (ESD)
- Offer assistance (SWCD)



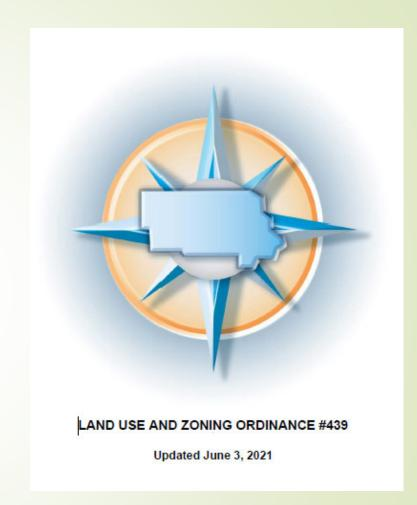


## PERMITTING / ESD

**ZONING ORDINANCE #439** 

Solar Farms – Interim use permit or Construction site permit


"The project site design shall include the installation and establishment of ground cover meeting the beneficial habitat standards consistent with Minnesota Statutes, section 216B.1642, or successor statutes and guidance as set by the Minnesota Board of Water and Soil Resources. The Solar Site Pollinator Habitat Assessment Form shall be completed to show that the beneficial habitat standard is met and submitted, along with the planting plan, with the construction site permit application."



## PERMITTING / ESD

#### **ZONING ORDINANCE #439**

- Financial guarantee required = 125% of the cost to implement
  - Letter of credit or cash.
  - Kept for minimum of 3 years
- Vegetation shall be maintained for life of solar project
- Fee required upfront covers SWCD time to review plan and conduct follow up inspections over 25-year period
- ESD shall be notified when site is seeded and who contact person is for inspections



# PERMITTING / ESD Ground cover plan review

Obtain
planting plan
and plan
review/
inspection
fee from
solar
company



Forward plan to SWCD for review and approval



Obtain cost estimate to install ground cover



Obtain financial guarantee (125% of estimate)





Stearns County SWCD is contracted by Stearns County Environmental Services to complete the following tasks:

- Complete Plan Reviews
  - Make sure the plan meets State requirements
- Complete Inspections
  - Inspect sites in the establishment period (year 1,2, & 3)
  - Inspect sites every 3 years after







#### **Plan Review**

What does the SWCD look for when completed a Plan Review?

- Seed Mix(s) composition
  - Number of species
  - Number of Grasses
  - Number of Forbs
  - Bloom periods
- Seed Mix calculations
  - Seeds/Sq/Ft
  - % of Forbs
- Tree/Shrubs Review (If used)
  - Species
  - Spacings

#### Low Growing Solar Array Dry Soils

This mix has been designed for solar projects as a groundcover under panel as part of solar arrays to provide benefits to a wide range of widlife species. The mix includes combinations of grasses, sedge and rushes to provide year-round cover and benefits to politinators.

BOARD OF WATER

MATURAL RESOURCES

			% of Mix		
Common Name	Scientific Name	Rate (lb/ac)	(by weight)	% by Seed	Seeds/sqft
side-oats grama	Boutelous curtipendula	1.50	7.83%	7.21%	3.31
blue grama	Bouteloua gracilis	0.31	1.63%	10.00%	4.59
nodding wild rve	Elvmus canadensis	0.01	1.0070	10.00 /0	4.00
junegrass	Koeleria macrantha	0.06	0.33%	10.00%	4.59
	Schizachyrium				
little bluestem	scoparium	0.75	3.91%	9.00%	4.13
prairie dropseed	Sporobolus heterolepis	0.50	2.61%	6.41%	2.94
	Grasses Subtotal	3.12	16.31%	42.63%	19.56
	Astragalus				
Canada milk vetch	canadensis	0.12	0.65%	1.70%	0.78
white prairie clover	Dalea candida	0.25 0.38	1.30%	3.79% 4.51%	1.74
purple prairie clover	Dalea purpurea		1.96%		2.07 4.59
nommon untrou	Achillea millefolium	<b>0.75</b> 0.01	0.04	0.10 0.89%	4.59 0.41
common yarrow Prairie Wild Onion	Achillea millefolium Allium stellatum	0.01	0.03%	0.89%	0.41
France VVIII Onion	Anemone	0.13	0.06%	1.11%	0.51
Canada anemone	canadensis	0.06	0.32%	0.39%	0.18
long-headed					
thimbleweed	Anemone cylindrica	0.06	0.33%	1.31%	0.60
common milkweed	Asclepias syriaca	0.31	1.63%	1.00%	0.46
whorled milkweed	Asclepias verticillata	0.08	0.41%	0.70%	0.32
	Astragalus				
ground plum	crassicarpus	0.19	0.98%	0.78%	0.36
narrow-leaved	Echinacea				
purple coneflower	angustifolia Futhamia	0.25	1.30%	1.39%	0.64
grass-leaved goldenrod	graminifolia	0.01	0.03%	1.74%	0.80
Northern Bedstraw	Galium boreale	0.01	0.03%	0.87%	0.80
rough blazing star	Liatris aspera	0.02	0.05%	0.61%	0.48
rough-spiked lobelia	Lobelia spicata	0.00	0.02%	2.24%	1.03
wild bergamot	Monarda fistulosa	0.03	0.16%	1.74%	0.80
large-flowered	Penstemon		0		
beard tongue	grandiflorus	0.09	0.49%	1.05%	0.48
Prairie Cinquefoil	Potentilla arguta	0.01	0.03%	1.16%	0.53
Virginia mountain	Pvcnanthemum	0.01	0.03%	1.10%	0.55
mint	virginianum	0.01	0.05%	1.66%	0.76
prairie coneflower	Ratibida columnifera	0.06	0.32%	2.09%	0.96
black-eyed susan	Rudbeckia hirta	0.05	0.24%	3.44%	1.58
field blue-eyed	Sisyrinchium				
grass	campestre	0.03	0.16%	1.13%	0.52
stiff goldenrod	Solidago rigida	0.03	0.16%	1.02%	0.47
showy goldenrod	Solidago speciosa	0.02	0.10%	1.20%	0.55
	Symphyotrichum				
heath aster	ericoides	0.01	0.03%	1.00%	0.46
smooth aster	Gymphyotrichum laeve	0.03	0.16%	1.37%	0.63
heart-leaved		0.00	0.1070	1.07.70	0.00
alexanders	Zizia aptera	0.12	0.65%	1.20%	0.55
	Forbs Subtotal	1.66	0.09	0.31	14.28
Bicknell's sedge	Carex bicknellii	0.12	0.65%	1.70%	0.78
short sedge	Carex brevior	0.12	0.83%	1.46%	0.78
anon accyc	Sedges Subtotal	0.18	0.001	0.03	1.45
Oats	Avena sativa	13.47	70.24%	13.08%	6.00
Odis	Cover Crop	13.47	70.24%	13.05%	6.00
	Subtotal	13.47	70.24%	13.08%	6.00
	Total	19.18	100.03%	100%	45.88



#### Plan Review – What did we learn?

#### Most plans provided are over complicated

- CAD drawings as plan map
  - One simple map showing solar fields and planting locations/acres is sufficient
- Multiple seed mixes
  - Most sites can utilize one or two seed mixes (Inside/Outside the fence)
- Many solar companies are unfamiliar with habitat establishment process
  - Pollinator habitat is not in their wheel-house and they don't have staff that do this type of work
- Many solar companies do not know where to look for professional installation
  - A vendor list should be provided to help solar companies connect with professional habitat companies



#### **Implementation Requirements and Plan**

The SWCD created a <u>fillable</u> <u>establishment</u> <u>plan</u> and <u>management</u> <u>plan</u>

The fillable plan helps in these ways:

- Helps keep plan applications consistent
- Provides the "How To" for establishment
- Provides the "How To" for management
- Provides seed mix guidelines
- Provides sample seed mixes for use
- More efficient


<u>Fillable Plan and Management form</u>

#### Solar Array Native Habitat Development for Pollinators Planting Plan



Project Name:				Plan	ting	g Year						
Solar Site - Sn	nith			2	201	9						
Planting Season	Milkweed % in I	Лiх	Number of Species in		N		of Wildflowe es in Mix	r		cies Bloo Summe	0	
Spring -	1.5%		27				19		3	11	5	

#### Scheduled Planting Application:



Please Attached the following to your plan:

- 1. Aerial Photo with Planting areas defined
- Seeding Mix(s) that will be used
- 3. Once planting is completed please supply your seed tags to the County Environmental Services Department

#### INSPECTIONS / ESD

- ESD updates spreadsheet for inspection due
  - Shared on Google Drive
- Inspect on years 1, 2, 3
  - Hopefully return financial guarantee
- Inspect every 3 years after fully established per plan and standard is met

Solar garden name	Vegetation Date	Vegetation FG Amount	Vegetation FG Release Date	1st Year Inspection	2nd Year Inspection	3rd Year Inspection	6th Year Inspectio n	9th Year Inspectio n
JSS Midtown Jolar LLC	October 29, 2019, Touch up May 14, 2020	\$20,477.50						
lichmond Solar	2018	\$77,092.50		9/27/2018	8/19/2019- vegetation is coming up well	Completed by Greg Berg - 9/3/20; due again 2021		
Vovel Brooten	June 2020	\$26,799.38		Complete d by Greg Berg on 10/1/20				
∕lichael Solar	2018			9/27/2018	8/19/2019- vegetation is coming up well	Completed by Greg Berg - 9/3/20; due again 2021		





#### **Inspections**

What does the SWCD look for when completing an inspection?

#### Establishment years (1-3)

- o Is the site establishing as expected?
- o Are there weed problems?
- Does it need to be moved?
- o Has it been mowed?

#### **Every 3-year inspection (Starting year 6)**

- o Is the site establishing/established?
- o Are there weed problems?
- o Does it need maintenance?
- Identify species and number of species





#### **Inspection Form**


 Stearns SWCD created an online form that is completed on a smartphone or tablet while in the field

The online form include a map and turn-by-turn directions to the site

- The SWCD is able convert data to .pdf or spreadsheets
- Very simple to use



#### Assessment form converted to fillable online form





VEGETAT	ION CONSUL	TANT		
Jason Selv	og			
PROJECT	COUNTY			
Stearns				
PROJECT	SIZE			
8.0				
EVALUAT	ON DATE			
8/4/2	021			
			 	=====
wildflowers	OF SITE DOI grasses, sedges, sta DNR list shoul	shrubs, trees)	 	/ER
5-2	5%			

### FOLLOW UP

- ESD sends inspection report to solar companies
- SWCD is available to answer questions on the inspection report





## **QUESTIONS?**

- Heidi Winskowski, Environmental Services Department
  - **320-656-3613**
  - ► <u>Heidi.Winskowski@co.stearns.mn.us</u>
- Ryan Rothstein & Jason Selvog, Stearns SWCD
  - 320-251-7800 ext. 3
  - ryan.rothstein@mn.nacdnet.net
  - jason.selvog@mn.nacdnet.net



