Annual Report on Clean Water Fund Appropriations



Minnesota Board of Water and Soil Resources

Annual Report to the Legislature



March 1, 2011

Legislative Charge:

Minnesota Session Laws 2009 Chapter 172 Article 2, Section 6(h) and Section 6, which read:

...The board, the commissioner of natural resources and the commissioner of the Pollution Control Agency to the legislature detailing the recipients and projects funded under this section; the anticipated water quality benefits of projects funded; the relationship of restoration projects to TMDL load allocations; the relationship of protection projects to monitored water quality trends; and individual county and aggregated statewide progress in: (1) identifying noncompliant SSTS, establishing maintenance oversight systems, and SSTS upgrades funded under this section; and (2) identifying and upgrading open lot feedlots under 300 animal units in shoreland.

The board shall submit a report on the expenditure and use of money appropriated under this section to the chairs of the House of Representatives and senate committees with jurisdiction over environment and natural resources and environment and natural resources finance by March 1 of each year. The report must provide detail on: the expenditure of funds, including maps; the effectiveness of the expenditures in protecting, enhancing, and restoring water quality in lakes, rivers, and streams and protecting groundwater from degradation; and the effectiveness of the expenditures in keeping water on the land.

Prepared by: Julie Blackburn, Matt Drewitz, Jon Fure, Jeff Hrubes, Paul Senne, David Weirens, Marcey Westrick and Steve Woods. This document was done in consultation from the Minnesota Pollution Control Agency and Minnesota Department of Natural Resources.

Estimated Cost of Preparing Report (as required by Minn. Stat. 3.197)

Total staff time:	\$1,500
Production/duplication:	\$30
Total:	\$1,530

BWSR is reducing printing and mailing costs by using the Internet to distribute reports and information to wider audiences.

Minnesota Board of Water and Soil Resources 520 Lafayette Road North St. Paul, MN 55155-4194 651-297-3767

This report is available at **www.bwsr.state.mn.us/cleanwaterfund** and available in alternative formats upon request.

Contents

Introduction / Purpose of the Clean Water, Land, and Legacy Amendment 1
Clean Water Fund Appropriation Summary 1
Reporting Requirements and Accountability1
BWSR Clean Water Fund Easement Programs 4
Riparian Buffer Conservation Easements 4
Outcomes and Effectiveness4
Maps
Wellhead Protection Area Conservation Easements7
Outcomes and Effectiveness7
Maps
BWSR Clean Water Fund Competitive Grant Program9
Feedlot Water Quality and SSTS imminent Health Threat Grant Program
Shifting FY2011 Allocations 12
Outcomes and Effectiveness13
Maps
Directed BWSR Clean Water Fund Expenditures
Anoka Conservation District
Hennepin County
Minnesota Conservation Corps
BWSR Administration of Clean Water Fund Expenditures 25
Appendix A: Complete list of FY 2011 Clean Water Fund Grant Recipients
Appendix B: Estimated Intermediate OutcomesB-1
Appendix C: Estimated Number of Non-compliant SSTS by County to Projects FundedC-1
Appendix D: Estimated Number of Non-compliant Feedlots by County to Projects FundedD-1

Introduction

The Minnesota Board of Water and Soil Resources (BWSR) is the state's soil and water conservation agency. BWSR administers programs in partnership with local organizations and private landowners that prevent sediment and nutrients from entering our lakes, rivers, and streams; enhance fish and wildlife habitat; and protect groundwater and wetlands.

This report outlines the comprehensive strategy used to implement the Fiscal Year (FY) 2011 appropriation to BWSR from the Clean Water Fund -- one of four funds established through the Clean Water, Land and Legacy constitutional amendment approved by voters in 2008. The amendment increases the sales tax by 3/8 of 1 percent and dedicates the revenue to preserving and protecting fish and wildlife habitat, clean water, parks and trails, and arts and cultural heritage.

The Clean Water Fund comprises 33 percent of the tax dollars collected from this amendment. Other funds through this amendment are the Outdoor Heritage Fund (33 percent), Parks and Trails Fund (14.25 percent), and Arts and Cultural Heritage Fund (19.75 percent).

Clean Water Fund Appropriation Summary

During the 2009 Legislative Session, \$18,705,000 in FY 2010 and \$20,655,000 in FY 2011 was appropriated to BWSR from the Clean Water Fund to implement nonpoint source pollution reduction programs. During the 2010 Legislative session, an additional \$1,100,000 was appropriated to three specific funding categories. Table 1 summarizes the programs and funding allocated under the appropriation.

Reporting requirements and accountability

BWSR has distributed approximately \$24 million in Fiscal Years 2010 and 2011 through a competitive grant process. Each grant applicant must meet various reporting requirements to demonstrate the effectiveness of these expenditures. These requirements are found in Minnesota Session Laws 2009 Chapter 172 Article 5, Section 7, Subdivision 4. Expenditures; Accountability and Minnesota Session Laws 2009 Chapter 172 Article 5, Section 7, Subdivision 5. Data Availability.

BWSR has also allocated \$3.69 million for permanent conservation easement projects to establish buffer strips adjacent to public waters, and is in the process of allocating \$1.43 million for conservation easements in wellhead protection areas. BWSR partners with Soil and Water Conservation Districts (SWCDs) to implement these conservation easement programs.

Projects paid for through the Clean Water Fund grants are scheduled to be completed during calendar years 2010-2012. Conservation easement projects may take up to three years to be completed.

Additionally, BWSR is overseeing \$1,500,000 in direct appropriations to the Anoka Conservation District and to Hennepin County, along with \$1,000,000 to the Minnesota Conservation Corp.

Because the specific conservation benefits are not reported until project implementation is complete and the accumulated improvements may not result in measurable water quality benefits for some time, this report will

focus on the process for awarding grants, the criteria that applicants were required to submit, and intermediate outcomes where applicable.

Representatives from the Minnesota state agencies receiving funding through the Clean Water Fund, including the Board of Water and Soil Resources, Department of Natural Resources and the Minnesota Pollution Control Agency, are collaborating on the Clean Water Legacy Effectiveness Tracking Project. The Project's goal is to develop a multi-agency clean water effectiveness tracking framework that will help clarify the connections between funds invested, actions taken, and clean water outcomes achieved.

Program	Allo	cation	n Description	
	FY10	FY 11		
Riparian buffer conservation easements	\$3.25M	\$3.69M**	Purchase and restore permanent conservation easements on riparian lands adjacent to public waters, except wetlands. Establish buffers of native vegetation that must be at least 50 feet where possible and no more than 100 feet.	
Wellhead protection conservation easements	\$1.0M	\$1.43M**	Permanent Conservation Easements on wellhead protection areas under MS 103F.515 Subd. 2, paragraph (d). Must be in drinking water supply management areas designated as high or very high by the Commissioner of Health.	
Runoff Reduction*	\$2.8M	\$3.39**	Grants to Watershed Districts (WDs) and Water Management Organizations (WMOs) for: 1) structural or vegetative practices that reduce storm water runoff from developed or disturbed lands or 2) to leverage federal funds for restoration, protection or enhancement of water quality in surface waters and to protect groundwater.	
Clean Water Assistance*	\$3.0M	\$3.0M	Grants to WDs, WMOs, Counties and Soil and Water Conservation Districts (SWCDs) to keep water on the land and to protect, enhance, and restore water quality in lakes, rivers and streams and to protect groundwater and drinking water.	
Shoreland Improvement*	\$1.5M	\$1.5M	Grants to be used to implement streambank, stream channel and shoreline protection and restoration grants for water quality.	
Feedlot Water Quality Improvement Grants*	\$2.0M	\$2.0M	For feedlots under 300 animal units on riparian land, to include water quality assessment to determine the effectiveness in protecting, enhancing and restoring water quality in lakes, rivers and streams and in protecting groundwater from degradation.	
Technical Assistance and Engineering	\$1.25M	\$1.5M	Targeted nonpoint restoration technical assistance and engineering that will be used to provide non-federal match for federal funds.	
Subsurface Sewage Treatment System (SSTS) Program Enhancement*	\$1.6M	\$1.9 M	Grants to counties to implement SSTS programs including inventories, enforcement, development of databases, and systems to insure SSTS maintenance and of reporting program results to BWSR and MPCA and base grants.	
Imminent health threat systems*	\$0.8M	\$1.0M	Grants to address imminent health threat and failing SSTS.	
Conservation drainage*	\$0.33M	\$0.33M	Technical assistance and grants to establish conservation drainage program in consultation with the Drainage Work Group. Program consists of projects to retrofit existing drainage systems with water quality practices, evaluate outcomes, and provide outreach. (\$200,000 is available for grants.)	
Anoka Conservation District	\$0.4M	\$0.6M	For 7-county metropolitan landscape restoration program for water quality and improvement projects.	
Hennepin County	\$0.5M	-	Grant for riparian restoration and stream bank stabilization in the 10 primary stream systems in Hennepin County. County will work with WDs and WMOs to identify and prioritize projects. To the extent possible, county shall employ youth through Minnesota Conservation Corp and Tree Trust. Must be matched by non-state sources, including in-kind contributions.	
Oversight, support, accountability reporting * Competitive grant pr	\$0.275M	\$0.315M	To provide state oversight of local government units that have received Clean Water Fund grants so that they comply with accountability reporting, and to prepare an annual report detailing recipients and projects funded, anticipated water quality benefits, and other outcomes. **Received additional funding during the 2010 Legislative Session	

Table 1: Summary of FY 2010 & 2011 Clean Water Fund Appropriation to BWSR

Clean Water Fund Conservation Easement Programs

The board adopted policy on Oct. 28, 2009 to establish payment rates and eligibility criteria for both easement programs that received Clean Water Fund appropriations, found in Minnesota Laws 2009, Chapter 172, Article 2. BWSR staff provided guidance to Soil and Water Conservation District (SWCD) staff statewide, and the SWCDs promoted the programs to landowners in their area.

Riparian Buffer Easement Program

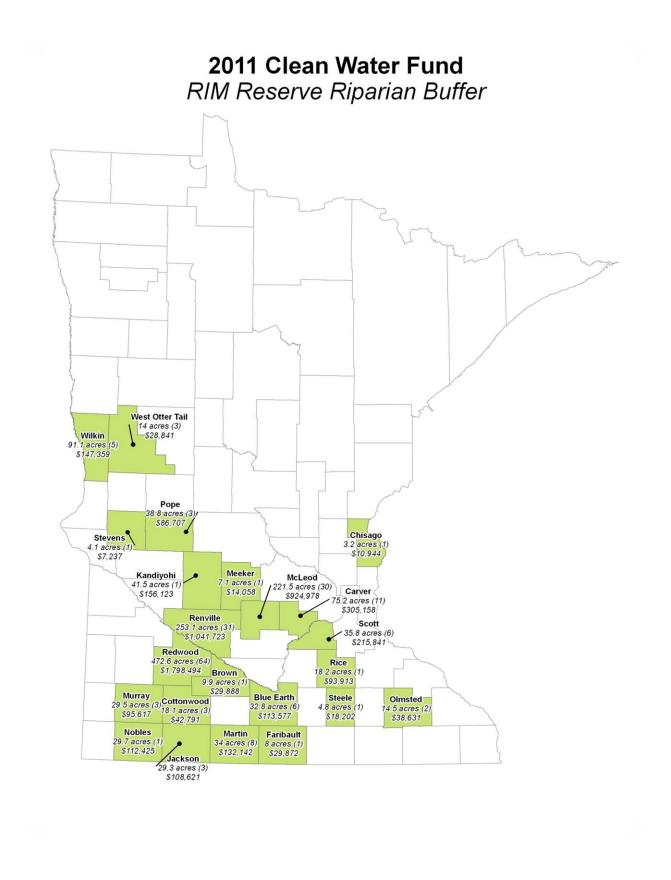
BWSR received \$3.25 million in Fiscal Year 2010 and \$3.69 million in Fiscal Year 2011 to acquire permanent Reinvest In Minnesota (RIM) Reserve conservation easements on riparian lands adjacent to public waters, except wetlands. Up to 5 percent could be used to administer the program. Lands that were targeted were new or existing USDA Conservation Reserve Program (CRP) contracts with cropping history. Participating landowners receive a payment to retire land in agricultural production, and to establish permanent buffers of native vegetation that must be at least 50 feet where possible and no more than 100 feet. A continuous statewide signup began Dec. 1, 2009. All funds available for Fiscal Year 2010 – FY 2011 were allocated by Feb. 1, 2010 (see Table 2).

Outcomes and Effectiveness

Buffer strips of native vegetation will be established on the above easement acres, all of which are adjacent to public waters. The program was targeted to critical CRP acres, so that these areas would be permanently protected instead of enrolled in short-term easements. BWSR and SWCDs worked with private landowners to enroll 187 easements that will permanently protect more than 1,486 acres in 23 counties.

Table 2: Clean Water Fund FY10 and 11 Riparian Buffer Easements Enrolled

SWCD	Easement Count	Easement Acres	Donated Acres	Easement Payments	Practice Payments	Total Payments
Blue Earth	6	32.8	1	113,577	*	113,577
Brown	1	9.9	0	29,888	*	29,888
Carver	11	75.2	0	305,158	*	305,158
Chisago	1	3.2	0	10,944	*	10,944
Cottonwood	3	18.1	3.1	42,791	*	42,791
Faribault	1	8.0	0	29,872	*	29,872
Jackson	3	29.3	0	108,621	*	108,621
Kandiyohi	1	41.5	0	156,123	*	156,123
Martin	8	34.0	0	132,142	*	132,142
McLeod	30	221.5	0	924,978	*	924,978
Meeker	1	7.1	1.5	14,058	*	14,058
Murray	3	29.5	0	95,617	*	95,617
Nobles	1	29.7	0	112,425	*	112,425
Olmsted	2	14.5	1.2	38,631	*	38,631
Otter Tail West	3	14	0	28,841	*	28,841
Роре	3	38.8	0	86,707	*	86,707
Redwood	64	472.6	0	1,798,494	*	1,798,494
Renville	31	253.1	0	1,041,723	*	1,041,723
Rice	1	18.2	0	93,913	*	93,913
Scott	6	35.8	0	215,841	*	215,841
Steele	1	4.8	0	18,202	*	18,202
Stevens	1	4.1	0	7,237	*	7,237
Wilkin	5	91.1	0.7	147,359	*	147,359
Subtotals	187	1,486.80	7.5	\$5,641,946		\$5,641,946
RIM Services	\$2,000/eas	ement				\$374,000
*Practice payments a	DTAL	\$6,015,946				



Wellhead Protection Conservation Easement Program

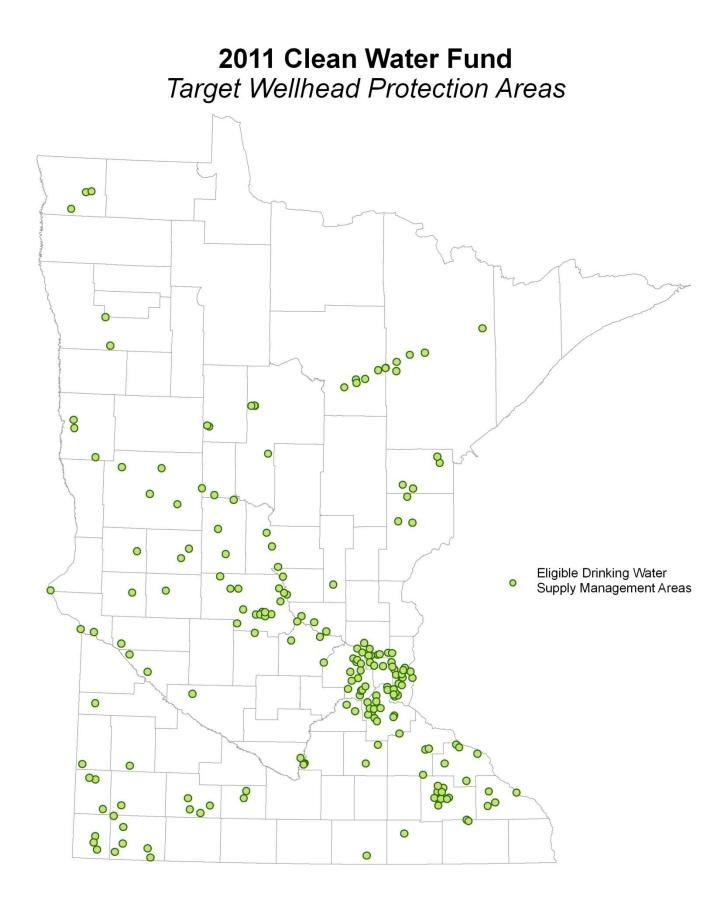
BWSR received \$1 million for FY 2010 and \$1.3 million for FY 2011 for this program, which is focused on converting agricultural land to grasslands and wetlands in areas where the vulnerability of the drinking water supply management area, as defined by Minnesota Rules, part 4720.5100, subpart 13, is designated as high or very high by the Minnesota Department of Health (MDH). An easement must enroll a majority (at least 51 percent) of the land in such an area.

Lands that were targeted were new or existing USDA Conservation Reserve Program (CRP) contracts with cropping history. The easements funded under this section are permanent, whereas CRP easements are for 10-15 years. Participating landowners receive a payment to permanently retire land in agricultural production, and to establish buffers of native vegetation.

MDH, in consultation with the Minnesota Department of Agriculture, provided BWSR with a list of the most vulnerable wellhead protection areas. SWCDs in those areas are promoting this easement option directly to eligible landowners. As of January 2011, two easements in Rock County have been acquired under this program that will protect 101.4 acres. Easement payments for these two projects are \$440,843.

Anticipated benefits of wellhead protection conservation easements

Restoring wetlands and grasslands within wellhead protection areas improves water quality by providing a greater distance between drinking water sources and agricultural chemical use. Changing land use from agricultural production to restored grasslands and wetlands has produced dramatic, measurable improvements in water quality. According to MDH, the city of Edgerton experienced a 50 percent reduction in the nitrate levels of its drinking water after landowners enrolled 60 acres of land in the city's wellhead protection area into CRP (Source: "The Protector, Newsletter for Minnesota's Source Water Protection Program," Volume 12, Summer 2004). Because these easements are permanent as opposed to the short-term CRP easements, the protection of these environmentally sensitive lands will stay secure.



Clean Water Fund Competitive Grant Program

In Fiscal Year 2011, with the exception of Feedlot Water Quality and SSTS Imminent Health Threat funds, BWSR administered a Competitive Grant Program to distribute available funds for programs indicated in Table 1. BWSR's funding authority for water management is derived from M.S. 103B.3369. Local government units (LGU) with state approved and locally adopted comprehensive local water management plans are eligible for financial assistance. The Competitive Grant Program also incorporated requirements of M.S. 114D.20, which directs the implementation of Clean Water Funds to be coordinated with existing authorities and program infrastructure. Those requirements are referenced in the Clean Water Fund Grants Policy adopted by the Board

(<u>http://www.bwsr.state.mn.us/grants/2011 BWSR CW Funds Policy.pdf</u>). Funding decisions were based on the best available scientific information, and the grants were directed to areas where clean water protection and restoration work is most needed and most effective. The Board approved this strategy on June 23, 2010.

The FY 2011 Competitive Grant application was open from August 4 through September 15. BWSR staff notified all eligible local government units of the application via email on June 30, July 30 and August 4, 2010. BWSR staff conducted nine information sessions across the state and on-line to review the grant programs. These sessions were held on July 26, 28, 29, 30 and August 3, 4, 5,11,17,18, of 2010. In addition, a Frequently Asked Question document was created and posted on the BWSR website to provide updated information to all applicants.

Local government units throughout the state submitted 159 applications for these competitive grants, and the total amount requested was more than \$28 million. BWSR staff initially reviewed and assessed applications. This assessment resulted in the separation of applications into high – medium –low groupings using the criteria for evaluation identified in the Clean Water Fund Request for Proposals. Applications identified as high and medium were then scored by an interagency team consisting of staff from the Minnesota Department of Agriculture (MDA), the Department of Natural Resources (DNR), the Pollution Control Agency (MPCA), the Department of Health (MDH), and BWSR based on the following criteria (Table 3):

Table 3: BWSR Competitive Clean Water Fund Grant Ranking Criteria	Maximum Points Possible
The proposed project demonstrates a high potential of long-term success based on project organization and management structure, partner support and public involvement within the project area.	15
The outcomes expected upon completion of the project initiatives on the water resources are identified, including a description of the resulting primary and secondary public benefits such as pollution reduction, or groundwater or drinking water protection, hydrologic restoration, or aquatic habitat improvement.	30
The application has a set of specific initiatives that can be implemented soon after grant award.	15
The proposal is based on priority protection or restoration actions listed in or derived from an approved Comprehensive Local Water Management Plan or approved TMDL Implementation plan.	30
Proposed activities have the goal of protecting groundwater or drinking water.	10
Total	100

All scores were combined and averaged to produce a numerical order of projects. Projects were funded based on their rank order and eligible grant category until available funds were expended. Ranked applications that targeted specific water resources or priority conservation practices but did not identify precise locations for installation of those practices received a maximum of 50 percent of requested funding to begin implementation and development of more specific project lists for future applications. Table 4 shows the breakdown of applications and funds awarded per grant program.

The BWSR Senior Management Team reviewed the recommendation provided by the interagency and BWSR staff teams on November 9, 2010. The BWSR Grants Program and Policy Committee reviewed the funding recommendation on November 17, 2010.

	••		•	
Grant Program	Applicatior FY10	ns Funded FY11	Total Funds FY10	Awarded FY11
Runoff Reduction	12	17	\$2,459,675	\$3,147,800
Clean Water Assistance	22	26	\$2,650,000	\$3,228,286
Shoreland Improvement	8	13	\$1,399,582	\$1,325,417
Imminent Health Threat Abatement	10	21	\$775,777	\$971,223
SSTS Program Enhancement	14	7	\$860,000	\$370,573
Conservation Drainage	5	3	\$200,000	\$313,500
Feedlot Water Quality Improvement	13	14	\$1,143,624	\$2,436,888
Technical assistance and engineering	9	12	\$921,814	\$1,645,187

Table 4: Clean Water Fund Applications Funded per Grant Program

Feedlot Water Quality and SSTS Imminent Health Threat Grant Program

In Fiscal Year 2011, BWSR administered the Imminent Health Threat SSTS Abatement and Feedlot Water Quality funds separately from the competitive grant process. The amount available for Feedlot Water Quality Management projects included \$ 765,000 from the FY 2010 appropriation that was not requested during the FY10 Competitive Grant process. For these two funds, BWSR administered a signup grant program in which eligible projects identified specific locations, identified pollutant problems, and remediation activities could proceed quickly. Eligible projects received funding until the funds were depleted if the specific criteria were met. Table 5 shows eligibility and funding priorities for these programs. The application period for both grant programs was from July 1-August 15, 2010 and for Feedlot Water Quality Grants from August 16-September 30, 2010. The BWSR Senior Management Team reviewed the Feedlot Water Quality Improvement and SSTS Imminent Health Threat Grant program recommendations on May 26, 2010. The Grants Program and Policy Committee reviewed the programs proposals developed by staff on June 8, 2010. The Board approved the final funding recommendations for the FY2011 Feedlot Water Quality and SSTS Imminent Health Threat Grant program for the FY2011 Feedlot Water Quality and SSTS Imminent Health Threat Grants at the June 23, 2010 meeting.

Table 5: Funding Eligibility Requirements and Priorities for the Feedlot Water Quality andSSTS Imminent Health Threat Grant Program

Feedlot Water Quality Improvement Eligibility Requirements	Feedlot Water Quality Improvement Funding Priorities
Less than 300 animal units	Feedlots having an Open Lot Agreement
Located in an impaired watershed or on riparian land	The date applications were received
MinnFARM rating of 1 or more Provide 25% of the project cost	Projects that are for feedlots having a Livestock Environmental Quality Assurance (LEQA) or other sanctioned stewardship plan
Have a specific project location identified	
SSTS Imminent Health Threat Eligibility	SSTS Imminent Health Threat Funding
Requirements	Priorities
Be identified as imminent health threat or failing	The date applications were received
Project owners must meet low income thresholds	SSTSs identified as an imminent health threat and were identified via an inventory
Have a specific project location identified	SSTSs identified as an imminent health threat and were not identified via an inventory
	SSTSs identified as failing
	Availability and applicability of other sources of funding

Shifting FY2011 Allocations

After the application periods for the Feedlot Water Quality, Imminent Health Threat Abatement grants and the Competitive Grants, \$267,027 of Feedlot Water Quality Grant funds and \$697,253 of SSTS Program Enhancement Grant funds remained unallocated. BWSR has authority under Laws of Minnesota 2009, Chapter 172, Section 6 to shift funds to "leverage federal or other non-state funds or to address oversight responsibilities or high priority needs identified in local water management plans." There were \$385,994 in eligible applications received during the SSTS Imminent Health Threat Abatement sign-up period in August that

were not funded due to insufficient funds; and, there were eligible applications received under the CWF Competitive Grants Program during September that were not funded due to insufficient funds. BWSR Senior Management Team met on November 9, 2010 and the Grants Program and Policy Committee met on November 17, 2010 to review options for utilizing the funds remaining in the two specific categories from the FY 2011 appropriation. The Grants Program and Policy Committee recommended to the full BWSR Board that \$385,994 in BWSR SSTS Inventory and Program Enhancement Grant Program funds be shifted to those eligible applications received during the SSTS Imminent Health Threat Abatement Sign-up period and, the remaining \$267,027 in CWF Feedlot Water Quality funds and \$311,259 of BWSR CWF SSTS Program Enhancement funds be shifted to eligible, ranked applications received during the CWF competitive application period.

Outcomes and effectiveness

The Board approved the final funding recommendations for the FY2011 Clean Water Fund Competitive Grants on December 15, 2010. Of the 159 applications received, 56 were recommended for funding. All applicants have been notified and grant agreements are being developed and finalized. Detailed work plans that become a component of the grant agreement will be developed by successful applicants in conjunction with BWSR staff. The Board specified a deadline for completion and approval of the work plans of March 31, 2011. Once work plans are approved and the grant agreements executed, projects will begin implementation in the spring of 2011.

Maps detailing FY 2011 project locations and some project examples are shown below. More detail regarding FY 2011 projects can be found in Appendix A. For maps detailing FY 2010 projects, go to: <u>http://www.bwsr.state.mn.us/cleanwaterfund/Annual_Report-FY2010.pdf</u>. and <u>http://www.bwsr.state.mn.us/cleanwaterfund/stories/</u>.

BWSR required grant applicants to estimate anticipated intermediate outcomes for proposed projects during the application process. Applicants used pollution reduction calculators, such as the Revised Universal Soil Loss Equation (RUSLE and RUSLE2), and similar tools for measuring effectiveness of keeping water runoff on the land through infiltration, diversion or collection (Appendix B). In FY 2010 and FY 2011, 98 grant applications have been funded through the BWSR Competitive Grant process. 26 are for water bodies listed as impaired that have a completed Total Maximum Daily Load study (TMDL); 47 are for water bodies listed as impaired that have a that have not completed a TMDL (32 of the 47 do have a TMDL study in progress); 25 are for water quality protection for water bodies that are not listed as impaired and are currently meeting state water quality standards.

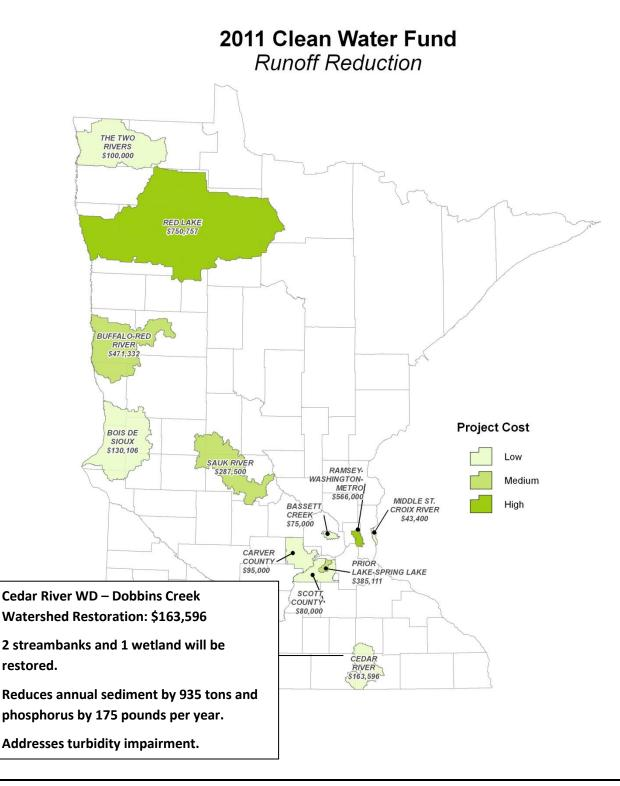
For specific project outcomes for SSTS Abatement and Feedlot Water Quality Management Grants, the Legislature required BWSR to compare the aggregated number of specific BMPs installed with Clean Water Fund grant dollars to the estimated number of projects to be addressed state-wide. For the abatement of imminent health threat SSTS's in Minnesota, the Minnesota Pollution Control Agency (MPCA), in their 2009 SSTS Annual Legislative Report, developed the following state-wide estimate:

- Number of onsite SSTS in MN = 521,000
- Estimated 'failing' SSTS = 113,000 (22%)
- Estimated Imminent Health Threats= 35,300 (7%)
- Estimated total failing and Imminent = 148,000 (29%)
- Source: <u>http://www.pca.state.mn.us/index.php/about-mpca/legislative-issues/legislative-reports/legislative-reports.html</u>

Through the efforts of the FY10-11 BWSR SSTS Abatement Grant program, 246 imminent health threat SSTS will be fixed (for a breakdown by county, see Appendix C). Of note, BWSR funds for SSTS Abatement were directed towards low income residents. Hence, more analysis would be needed to determine what portion of the estimated 35,300 imminent health threat SSTS statewide would fall into the low income category. In addition to the SSTS imminent health threat funds, SSTS Program Enhancement Funds have resulted in 40-plus lakes and five river stretches that will have septic system and SSTS Database development or upgrade in 17 counties and one city.

In 2008, the BWSR updated the Feedlot Financial Needs Study that provides estimates of the number of feedlots that are required to be in compliance with the Minnesota State Feedlot Rules (Chapter 7050) and the estimated associated costs for those feedlots to come into compliance (http://www.bwsr.state.mn.us/publications/Feedlot Financial Needs-2008.pdf). This study estimates that approximately 5,050 feedlot enterprises fewer than 300 animal units in size need to come into compliance with State feedlot rules. This study estimates that approximately 27% of feedlot enterprises are non-compliant. The study did not differentiate been feedlots located within or outside of any riparian shore land zone. 2011 feedlot registration data from the Minnesota Pollution Control Agency was also reviewed. Using the same 27% non-compliance rate, it is estimated that 3,882 feedlot enterprises fewer than 300 animal units are non-compliant.

Through the BWSR Feedlot Water Quality Management grant funds from the Clean Water fund in FY10-11, a total of 89 feedlots that contain fewer than 300 animal units and located within riparian shore land areas will be fixed. Appendix D provides a breakdown of feedlots fixed by county in comparison to recent 2011 MPCA registered feedlot data from counties participating in the MPCA delegated feedlot program.

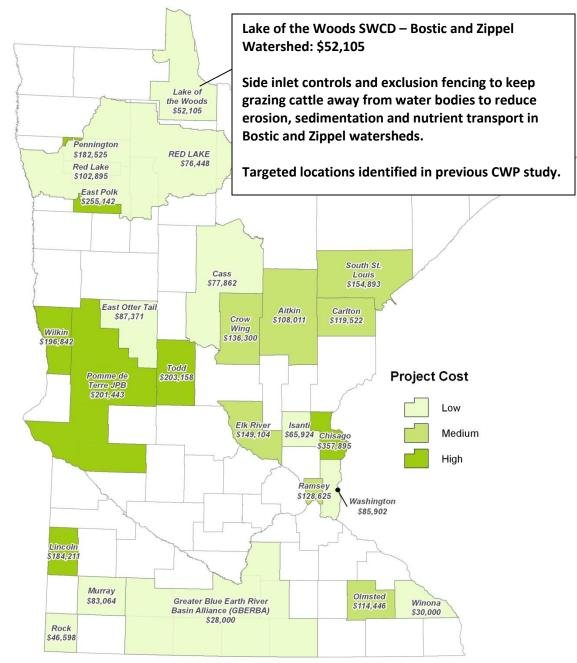


Runoff Reduction Grants:

Total Funds Awarded \$3,147,800

Only Watershed Districts and Water Management Organization were eligible to apply for these funds. Funds are to be used for structural and vegetative practices to reduce stormwater runoff and to retain water on the land to reduce the movement of sediment, nutrients and pollutants.

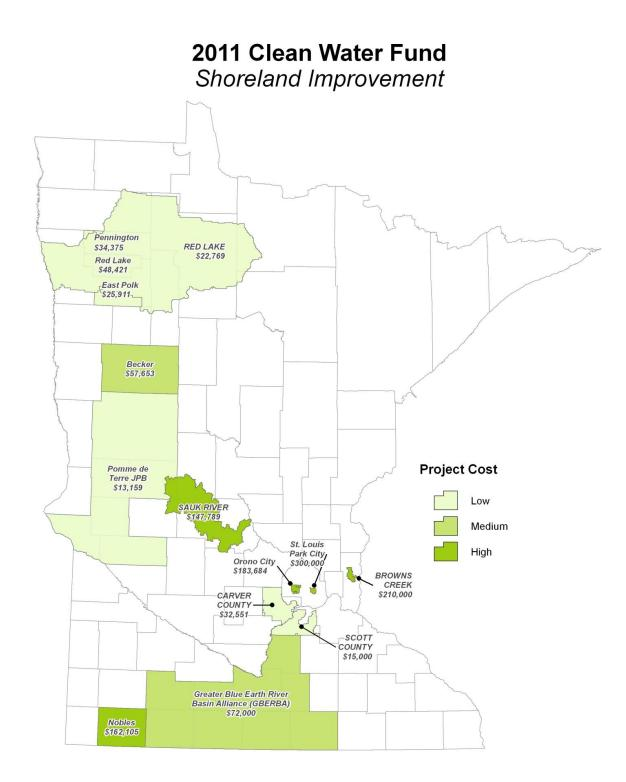
2011 Clean Water Fund *Clean Water Assistance*



Clean Water Assistance Grants:

Total Funds Awarded \$3,228,286

WDs, WMOs, Soil and Water Conservation Districts and Counties were eligible to apply for these funds. Funds are to be used to keep water on the land, and to protect, enhance and restore water quality in lakes, rivers and streams and to protect groundwater and drinking

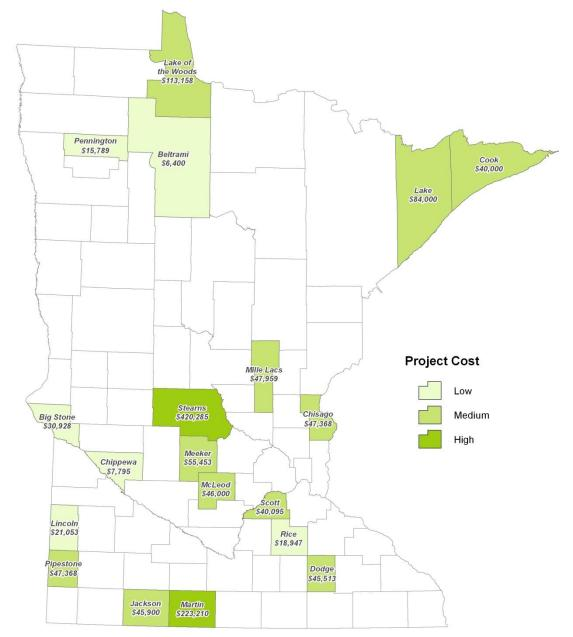


Shoreland Improvement Grants:

Total Funds Awarded \$1,325,417

Shoreland Improvement Grants are to be used to implement streambank, stream channel and shoreline protection and restoration grants for water quality.

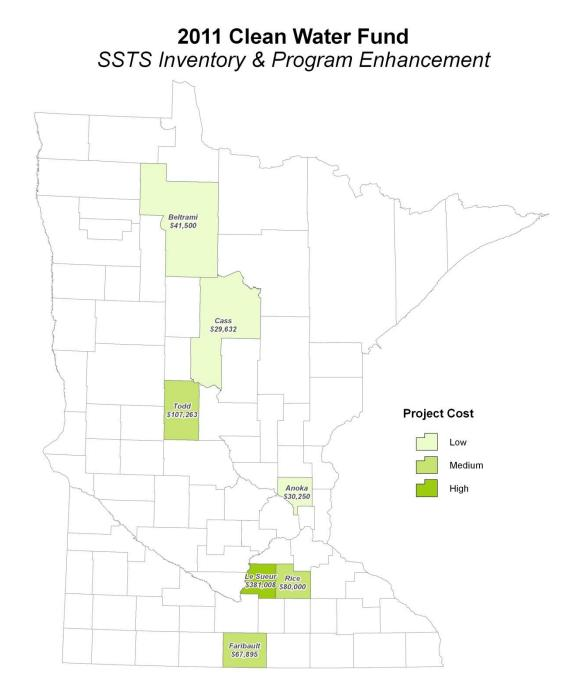
2011 Clean Water Fund SSTS Imminent Health Threat Abatement



SSTS Imminent Health Threat Grants:

Total Funds Awarded \$971,223

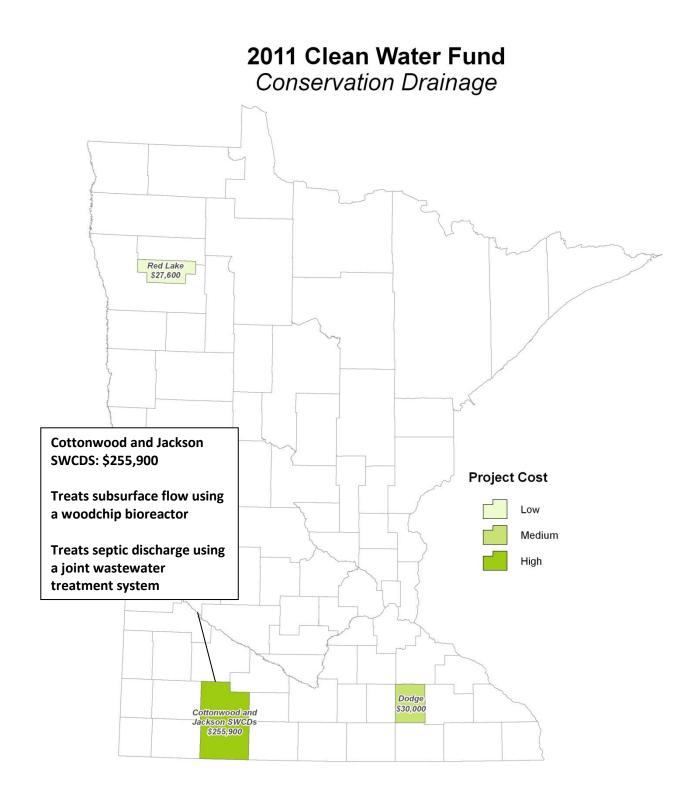
Subsurface Sewage Treatment System (SSTS) Imminent Health Threat grants address failing septic systems that have direct impacts to critical water resources of concern. Applications that were funded indentify landowners with problem septic systems and provide financial assistance to low-income homeowners to upgrade their systems.



SSTS Program Enhancement Grants:

Total Funds Awarded \$370,573

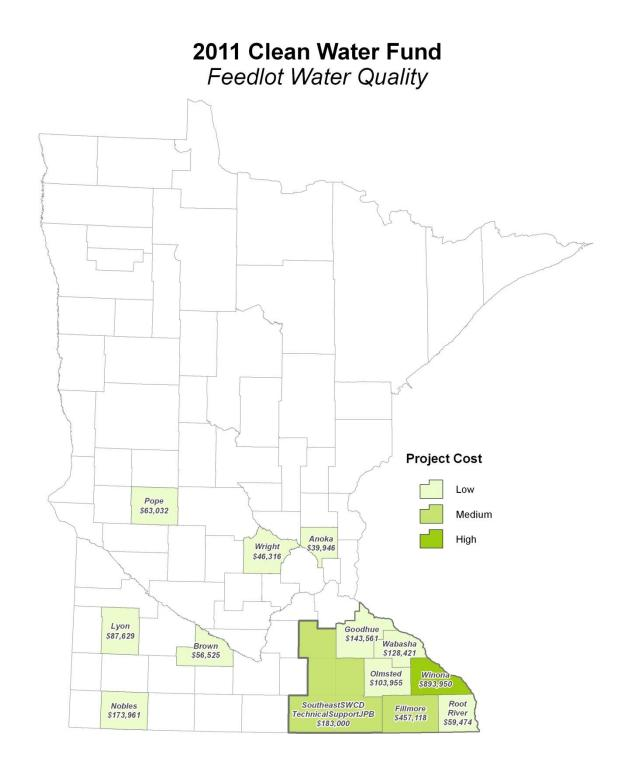
Counties are eligible for these grants, abiding by MS 115.55 Sec. 2, to implement SSTS programs including inventories, enforcement, databases and systems to insure SSTS maintenance reporting programs. Counties must abide by Minnesota Rules 7080 and their locally adopted SSTS ordinance when implementing grants from this appropriation. Seven applications totaling \$370,573 were recommended for funding. Additionally, \$870,000 in grants were awarded to counties through MPCA for SSTS programs. These grants are part of the BWSR Natural Resources Block Grant program.



Conservation Drainage:

Total Funds Awarded \$313,500

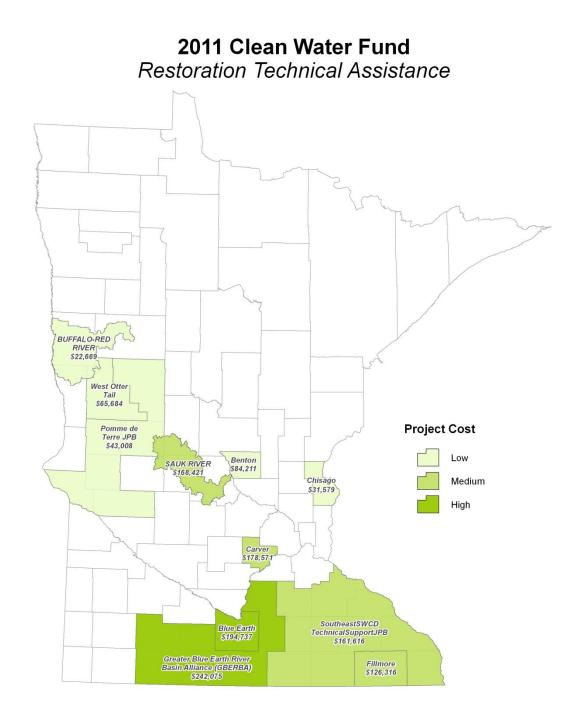
Pilot projects to retrofit existing drainage systems with water quality improvement practices will receive \$313,500 in Conservation Drainage Grants.



Feedlot Water Quality Management Grants:

Total Funds Awarded \$2,436,888

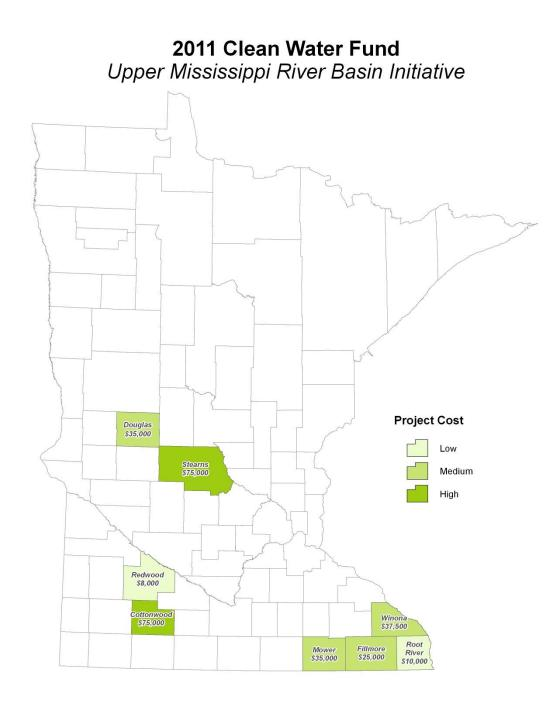
Feedlot Water Quality Management Grants provide financial assistance to fix existing feedlot pollution problems from feedlot operations less than 300 animal units in size and located in a riparian area or impaired waterway.



Technical Assistance & Engineering Grants:

Total Funds Awarded \$1,318,887

Targeted Nonpoint Restoration Technical Assistance and Engineering will enable local government units to build capacity and provided needed technical assistance.



Technical Assistance & Engineering Grants: Mississippi River Basin Initiative Total Funds Awarded: \$326,300

\$326,300 of the Targeted Nonpoint Restoration Technical Assistance and Engineering will enable local government units to leverage federal dollars for the Mississippi River Basin Initiative.

Non-Competitive BWSR Clean Water Fund Expenditures

All counties are required to pass ordinances countywide regulating SSTS countywide. Under Minnesota Laws 2009, Chapter 172, Section 6(j), BWSR may award base grants to counties for SSTS programs. BWSR allocated \$739,587 equally in both fiscal year 2010 and 2011 to counties for SSTS ordinance administration.

Directed BWSR Clean Water Fund Expenditures

BWSR received direct legislative appropriations for the Anoka Conservation District and for Hennepin County in FY 2010. BWSR entered into grant agreements with both entities as provided by these appropriations under Minnesota Laws 2009, Chapter 172, Section 6. Work plans were developed and integrated with the executed grant agreements. Implementation of the work plan activities is ongoing.

Anoka Conservation District

A direct appropriation of \$400,000 in FY 2010 and \$600,000 in FY2011 for the Anoka Conservation District (ACD) is for the metropolitan landscape restoration program for water quality and improvement projects in the seven-county metro area.

The goal of the program is to improve water quality in locally identified high-priority water resources. ACD is working with other metro-area local government units to fully utilize program cost-share funds and to leverage local funds to install the most cost-effective practices available to treat stormwater runoff. Assessments developed as part of this program will include identifying site-specific best management practices for pollutant and stormwater volume load reduction estimates, installation cost estimates, and long-term operation and maintenance cost estimates.

Hennepin County

The law also included a direct appropriation of \$500,000 in FY2010 to Hennepin County for riparian restoration and stream bank stabilization in the county's 10 primary stream systems. The money is funding projects to protect, enhance and help restore the water quality of five streams and downstream receiving waters.

- Bassett Creek
- Plymouth Creek
- Nine Mile Creek

- Riley Creek
- Elm Creek

Conservation Corps of Minnesota and Iowa

BWSR is required to contract with the Conservation Corps of Minnesota and Iowa (formerly Minnesota Conservation Corps), or CCMI, for installation of conservation practices benefitting water quality for at least \$500,000 in each year of the 2010-11 biennium. The Board approved reserving the following funds from Table 1 to comply with this appropriation:

\$200,000 from the Runoff Reduction Grants

\$200,000 from the Clean Water Assistance Grants

\$100,000 from the Shoreland Improvement Grants

A list of 2010 CWF funded projects can be found at the following webpage: http://www.conservationcorps.org/content/clean-water-funding-opportunity#work

As part of the process, BWSR staff has worked with the CCMI to ensure the following procedures are followed:

- Eligible local governments have an initial 30-day application period.
- CCMI has 30 days to review proposals and make a list of projects, consistent with the Clean Water Fund appropriation (Laws of Minnesota, Chapter 172, Section 6).
- CCMI sends the list of projects to the appropriate BWSR Clean Water Specialist for their review and approval before commitments are made to applicants. This will be accomplished within the 30-day CCMI review period.
- After initial allocations, any remaining funds are available on a first-come, firstserved basis by any eligible local government.
- CCMI will report financial information on the use of state funds, and the local government will report outcome and match information in eLINK.

BWSR Administration of Clean Water Fund Expenditures

The Board will be using existing authorities, polices, and staff, along with the processes outlined previously, to implement Clean Water Fund programmatic activities. The Board will be utilizing the eLINK4WEB reporting program to track all Clean Water Fund grant-related projects.

The goal of the Clean Water Funding directed to BWSR is to reduce non-point source pollution by providing Clean Water Fund dollars to local government units for on-the-ground activities, many of them installed on private lands that will result in improved and protected surface and ground water. Clean Water Funding appropriated to BWSR also will provide oversight of the local government units that receive these dollars to insure accountability and transparency for the public by reporting the outcomes of these dollars. BWSR received a total of \$816,000 (\$275,000 in Clean Water Program Oversight and \$541,000 in Clean Water Program Administration) in FY 2010 and a total of \$889,000 (\$315,000 in Clean Water Program Oversight and \$574,000 in Clean Water Program Administration) in FY 2011 to provide oversight and administration of Clean Water Fund dollars. BWSR has funded three full-time positions charged with getting protection and TMDL-derived restoration strategies adopted into local water plans, directing \$30 million of grant funds to priority areas and activities, and aligning administrative procedures to optimize leveraging of non-state funds with low transaction costs. In our efforts to document results and increase technical capacity for the local delivery system, a training program coordinator position has been established. Portions of two other technical staff positions with duties related to reporting and outcomes are being funded with these dollars. As appropriations for non-point restoration and protection continue to ramp up, BWSR funding for additional full-time staff may be necessary to insure that local implementation produces realworld outcomes.

Appendix A

	Table A-1: List of FY 2011 Clean Water Fund Grant Recipients						
CWA= Clean Water Assistance; RR= Runoff Reduction; RTA = Restoration Technical Assistance; SL = Shoreland							
County	Applicant	Project Title	Project Abstract	Total Grant Request	Total Grant Awarded		
Multi- County	SE SWCD Technical Support Joint Powers Board	Nutrient Management in the Lower Mississippi River Watershed	Two nutrient management specialists will assist landowners in an eleven county area with writing nutrient management plans and implementing BMP's for manure and fertilizer use.	\$161,616 (RTA)	\$161,616 (RTA)		
Ramsey	Ramsey Conservation District	Protecting Ramsey County's Drinking Water Supply Management Areas	This project will target the sealing of abandoned and unused wells within groundwater recharge zones of municipal water supply wells.	\$188,947 (CWA)	\$128,625 (CWA)		
Multi- County	Greater Blue Earth River Basin Alliance	Blue Earth River Basin Clean Water Fund Positions	This project will help fund and support 4 positions assisting landowners and local units of government within the Greater Blue Earth River basin. The positions include: nutrient management specialist, conservation agronomist, urban outreach specialist, and a watershed technician for the Cobb River sub- watershed.	\$242,075 (RTA)	\$242,075 (RTA)		
Red Lake	Red Lake Watershed District	Grade Stabilization for Reduction of Sedimentation in the Thief River	This project will result in the installation of six grade stabilization structures, side water inlets, and stream bank stabilization in the lower 2.5 miles of CD20.	\$187,974 (RR/SL)	\$187,974 (RR/SL)		
Lincoln	Lincoln SWCD	Verdi Wellhead Protection Area Project - 2011	This project will reduce nitrate levels in the Verdi well field drinking water supply by providing landowners educational information and incentives by developing nutrient management plans, utilizing variable rate technology, utilizing nitrogen stabilizers/nitrogen efficiency products, and installing targeted filter strips.	\$184,211 (CWA)	\$184,211 (CWA)		

County	Applicant	Project Title	Project Abstract	Total Grant Request	Total Grant Awarded
Fillmore Fillmore SWCD	ManagementWhiInitiative for theassiRoot, Whitewaterand	A Grazing Management Specialist in the Root and Whitewater watersheds will provide technical assistance for developing prescribed grazing plans and implementing grazing practices through EQIP and other programs.	\$126,316 (RTA)	\$126,316 (RTA)	
Rock	Rock County SWCD/Land Mgt	Rock River Turbidity and Fecal Coliform Reduction	This project will stabilize 1600' of eroding stream bank and also reduce storm water runoff with the installation of 3 rain gardens within the city of Luverne.	\$46,598 (CWA)	\$46,598 (CWA)
Red Lake	Red Lake County SWCD	Accelerated Erosion Control Projects in the Red Lake River Watershed	This project will reduce sediment from high priority sites by installing two grassed waterways, two grade stabilization structures and stabilizing, a stream bank.	\$102,895 (CWA)	\$102,895 (CWA)
Benton	Benton SWCD	Little Rock Impaired Waters Kickoff	This project will accelerate the adoption of high priority BMP's in the Little Rock Lake and Creek watersheds. Efforts will include a new watershed wide irrigation water management program that is intended to be funded by irrigators by the end of the grant program.	\$103,745 (RTA/SL)	\$84,211 (RTA)
Nobles	Nobles SWCD	Langseth Family (Lake Ocheda) Shoreline Improvement Project	This project will improve a 1600 foot lake shoreline resulting in improved water quality, fishery and upland habitat, historical preservation and improved drinking water supplies in Lake Ocheda.	\$162,105 (SL)	\$162,105 (SL)

Г

٦

Table A-1: List of FY 2011 Clean Water Fund Grant Recipients						
CWA= Clean Water Assistance; RR= Runoff Reduction; RTA = Restoration Technical Assistance; SL = Shoreland						
County	Applicant	Project Title	Project Abstract	Total Grant Request	Total Grant Awarded	
Wilkin	Wilkin Soil and Water Conservation District	Lower Otter Tail River Sediment Reduction Project Phase IV	This project will install water control structures, side-inlets, and buffer strips into county ditch systems. Additionally, these practices will provide significant flood control benefits by storing water on the land.	\$196,842 (CWA)	\$196,842 (CWA	
Carver	Carver County	Carver County Fecal Coliform Implementation IV	Carver County has been targeting sub-watersheds of Carver, Bevens, and Silver Creeks. This application will continue funding for staff and programs that are currently set to expire in June, 2011	\$178,571 (RTA)	\$178,571 (RTA)	
Winona	Winona County	Winona County Well Sealing Cost share Project	This project will be used for sealing wells in a targeted area in effort to prevent groundwater contamination.	\$30,000 (CWA)	\$30,000 (CWA)	
Olmsted	Olmsted Soil and Water Conservation District	Protecting Groundwater by Assisting Oronoco Residents in Well Sealing	The City of Oronoco is nearing completion of its municipal water system. This project will provide cost-share to residents connecting to the Oronoco Water System that have unused or abandoned wells that need to be sealed to protect groundwater.	\$128,866 (CWA)	\$114,446 (CWA)	
Mower	Cedar River Watershed District	Dobbins Creek Watershed Restoration	This project will implement activities in the 2009 Ag Watershed Restoration study funded by BWSR. Practices to be installed include: a wetland restoration and stream stabilizations that will trap sediments and stabilize stream banks in the Dobbins Creek Watershed.	\$163,596 (RR/SL)	\$163,596 (RR)	
Hennepin	Bassett Creek Watershed Management Commission	Wirth Lake Outlet Modification Project	This project is the only project listed in the Wirth Lake TMDL implementation plan. By preventing backflow from Bassett Creek, the Wirth Lake outlet modification will reduce the TP load to the lake.	\$75,000 (CWA)	\$75,000 (RR)	

CWA= Clean Water Assistance; RR= Runoff Reduction; RTA = Restoration Technical Assistance; SL = Shoreland							
County	Applicant	Project Title	Project Abstract	Total Grant Request	Total Grant Awarded		
Grant	Pomme De Terre River Association	Pomme de Terre River Watershed Best Management Practice (BMP) Initiative	This is a five SWCD/County cooperative project to accelerate the implementation of BMPs within the Pomme de Terre River Watershed. Our goal is to reduce sedimentation by 26,601 tons/yr and phosphorus loading by 26,621 lb/yr. Fecal coliform contamination will also be reduced in the Pomme de Terre River.	\$502,684 (CWA)	\$257,610 (RR/SL/RTA)		
Otter Tail	East Otter Tail Soil and Water Conservation District	East Otter Tail Groundwater Protection Project	This project will provide incentives to encourage irrigation producers to convert high or medium pressure irrigation systems to low pressure systems, which will prevent potential nitrate-nitrogen and other potential groundwater contamination through leaching due to over irrigation	\$174,742 (CWA)	\$87,371 (CWA)		
Stearns	Sauk River Watershed District	Sauk River Runoff Reduction and Riparian Restoration	This project will install 29 urban stormwater/shore land projects on private property and 7 on city or school property.	\$435,289 (RR/SL)	\$435,289 (RR/SL)		
Pennington	Pennington SWCD	Judicial Ditch #30 & #18 Buffer Initiative	This project will provide incentive payments for landowners to install 50' wide buffer strips and grade stabilization structures from field ditches along 24 mile ditch system.	\$187,687 (CWA)	\$93,844 (CWA)		
St. Louis	South St. Louis Soil & Water Conservation District	Miller Creek Urban Trout Stream Restoration Projects	This project will restore 3,400 ft. of Miller Creek, a designated trout stream in Duluth.	\$154,893 (CWA)	\$154,893 (CWA)		

County	Applicant	Project Title	Project Abstract	Total Grant Request	Total Grant Awarded
Kittson	Two Rivers Watershed District	Lake Bronson Watershed Runoff Reduction Project	The project will reduce runoff and decrease movement of sediment, nutrients and bacteria by targeting, prioritizing and installing vegetative practices within Lake Bronson and upland subwatersheds. Emphasis will be placed on State Ditch 90, 91 and 95 which are subwatersheds within the Two Rivers Watershed District (TRWD).	\$200,000 (CWA)	\$100,000 (RR)
Washington	Brown's Creek Watershed District	Brown's Creek Thermal Load Reduction	Brown's Creek Watershed District and Oak Glen Golf Course will partner to achieve significant thermal and sediment reductions in biologically impaired Brown's Creek by installing 2.25 acres of buffer and restoring 1300 feet of stream bank.	\$210,000 (SL)	\$210,000 (SL)
Lake of the Woods	Lake of the Woods Soil and Water Conservation District	Bostic and Zippel Watershed Stabilization and Water Retention Project	This project will reduce erosion, sedimentation, and nutrient transport within the Bostic and Zippel Watersheds by installing grade stabilization, side water inlets, and gully stabilization projects and developing a water retention plan.	\$52,105 (CWA)	\$52,105 (CWA)
Todd	Todd Soil & Water Conservation District	Swan River Headwaters Clean Water Fund	This project targets nineteen landowners within the Swan River Watershed. The practices installed will control pollutants and sediment from entering surface waters.	\$203,158 (SL)	\$203,158(CWA)
Hennepin	City of St. Louis Park	Minnehaha Creek Stream Meander - St. Louis Park	This project aims to re-meander a section of Minnehaha Creek. The project will include increased riparian buffers, stream bank stabilization, vegetative restoration, and construction of water quality treatment practices.	\$300,000 (SL)	\$300,000 (SL)
Sherburne	Elk River Watershed Association	Elk River Watershed Pollution Loading Reduction Project	Elk River Watershed Association (ERWSA) has commitments from cooperators to restore shore lands, treat stormwater, manage manure and create a wetland.	\$149,104 (SL)	\$149,104 (CWA)

Table A-1: List of FY 2011 Clean Water Fund Grant Recipients									
CWA= Clean Water Assistance; RR= Runoff Reduction; RTA = Restoration Technical Assistance; SL = Shoreland									
County	Applicant	Project Title	Project Abstract	Total Grant Request	Total Grant Awarded				
Isanti	Isanti County Zoning Department	Isanti County Native Grass/ Stormwater BMP Demonstration Project	The project will reduce runoff and protect groundwater by establishing native plantings on at least 150 acres of private lands in priority areas and establish stormwater reduction and other BMP projects in county parks.	\$145,484 (CWA)	\$65,924 (CWA)				
Red Lake	Red Lake County SWCD	Accelerated Streambank & Shoreland Projects in the Clearwater River Watershed.	This project will construct two streambank stabilizations identified in an Erosion Site Inventory conducted by Red Lake County SWCD.	\$103,789 (CWA)	\$48,421 (SL)				
Scott	Prior Lake- Spring Lake Watershed District	Spring and Prior Lake Upper Watershed Stormwater Runoff Volume Reduction	This project will store an additional 186 ac-ft of stormwater per year in the upper watershed of Spring and Prior Lake through wetland reestablishment and restoring natural infiltration capacity of several topographic depressions.	\$195,600 (RR)	\$195,600 (RR)				
Pennington	Pennington SWCD	The Ralph Engelstad Arena Raingarden Project	The Ralph Engelstad Arena covers about two city blocks and is covered by 85-90% impervious surface. This project will utilize multiple raingardens to store water onsite and control stormwater runoff.	\$88,681 (CWA)	\$88,681 (CWA)				
Aitkin	Aitkin County SWCD	Cedar and Farm Island Lakes, Reversing the Downward Trend	Cedar and Farm Island are large recreational lakes located in the Aitkin/Brainerd Lakes area. Both lakes are showing significant downward trends in water clarity. This project seeks to reverse that trend before these lakes degrade further.	\$108,011 (CWA/SL)	\$108,011 (CWA)				
Multi- County	Greater Blue Earth River Basin Alliance	Agricultural Shoreland Initiative	This project will identify DNR protected shoreland in GBERBA counties without a 50' buffer. Implementation of buffers and landowner Education will also be undertaken.	\$267,368 (CWA)	\$100,000 (CWA/SL)				

County	Applicant	Project Title	Project Abstract	Total Grant Request	Total Grant Awarded
Stearns	Sauk River Watershed District	Technical Assistance for Sauk River Watershed - Mississippi River Basin Initiative	This project will provide technical assistance for the Upper Mississippi River Basin Initiative (MRBI) project in the Sauk River Watershed.	\$231,579 (CWA)	\$168,421 (RTA)
Clay	Buffalo-Red River Watershed District	Wolverton Creek Restoration and Sediment Reduction Project	This project aims to reduce erosion and sedimentation in Wolverton Creek by installing side inlets, buffer strips, conservation tillage, and channel restoration design.	\$306,837 (RTA)	\$253,229 (RR)
Chisago	Chisago Soil and Water Conservation District	Chain of Lakes Stormwater Retrofit Assessment Best Management Practices	The Chisago Lakes Chain of Lakes Stormwater Retrofit Assessment has assessed 54 small watersheds for the optimal locations for best management practices. A long list of BMPs has been identified and this project will take the next step is to design and install priority projects.	\$230,526 (CWA)	\$230,526 (CWA)
Scott	Prior Lake- Spring Lake Watershed District	Upper Prior Lake – Targeted Stormwater BMP Retrofits & Enhancements	This project will enhance 11 existing water quality ponds to include iron-sand enhanced filtration, hydro period modification and increased storage. In addition, 39 retrofit bioretention raingardens targeted in untreated subwatersheds and a 210 SF permeable pavement area will be constructed.	\$189,511 (CWA)	\$189,511 (RR)
Clay	Buffalo - Red River Watershed District	Upper South Branch BMP Strategic Implementation Plan	LiDAR terrain analysis will be used to determine BMP locations to reduce sediment loads and runoff contamination. BMPs will be implemented at these locations.	\$135,364 (RTA)	\$135,364 (RTA/RR)

County	Applicant	Project Title	Project Abstract	Total Grant Request	Total Grant Awarded	
Scott	Scott Watershed Management Organization	Sand Creek & Prior Lake/Spring Lake Watersheds Wetland Restoration Project	This proposal is to fund Early Adopter payments to promote participation in a regional watershed project having the goal of improving water quality and expanding wildlife habitat by permanently restoring and enhancing up to 500 acres of wetlands in the Sand Creek and Prior/Spring Lake Watersheds.	\$80,000 (RR)	\$80,000 (RR)	
Otter Tail	West Otter Tail SWCD	Otter Tail and Pelican River Implementation	This project will help promote and design BMPs that are priorities in the Lower Otter Tail Watershed TMDL implementation plan.	\$65,684 (RTA)	\$65,684 (RTA)	
Traverse	Bois de Sioux Watershed District	Mustinka River Turbidity TMDL Implementation Project	This project will work to complete goals outlined within the Mustinka River TMDL Implementation Plan. Implementing BMPs will annually reduce a total of 31,250 tons of sediment and 31,250 pounds of phosphorus loading into the Mustinka River.	\$260,211 (RR)	\$130,106 (RR)	
Pennington	Pennington SWCD	Halvorson Streambank Restoration	Stabilize 300' of the Thief River streambank to protect a home plus improve water quality in impaired water and a city drinking water supply.	\$34,375 (SL)	\$34,375 (SL)	
Carlton	Carlton SWCD	Elim Creek Restoration Through Aging Sediment Retention Structure Removal	This project will remove three, 30 year old sediment control structures and restore 1/3 mile of Elim Creek. The project will correct 304 tons of soil loss and remove the threat of 956 tons of sediment transport to the North Fork of the Nemadji River that is impaired for turbidity.	\$119,522 (CWA)	\$119,522 (CWA)	
Blue Earth	Blue Earth County	Blue Earth County Shoreland Buffer Initiative	Restoration technical assistance will be targeted in shoreland areas within impaired watersheds to establishment of riparian buffers and other practices.	\$136,842 (RTA)	\$136,842 (RTA)	

CWA= Clean \	Water Assistance		t of FY 2011 Clean Water Fund Grant F on; RTA = Restoration Technical Assistance; SL = Shorelar	•	
County	Applicant	Project Title	Project Abstract	Total Grant Request	Total Grant Awarded
Chisago	Chisago Soil and Water Conservation District	St. Croix River escarpment gully stabilization inventory and outreach program	This project will inventory the active gully erosion sites along the St. Croix River escarpment from the Wild River State Park entrance south to the County line. This inventory will be utilized to contact landowners and begin the process of developing a plan to implement BMP's.	\$31,579 (RTA)	\$31,579 (RTA)
Becker	Becker Soil & Water Conservation District	Campbell Creek Phosphorus and Sedimentation Reduction Project	Continue the successful efforts of erosion and sediment reduction in the Campbell Creek/Floyd chain of lakes area and the Buffalo River through the installation of sediment and erosion control basins and native buffers.	\$57,653 (CWA)	\$57,653 (SL)
Ramsey	Ramsey Washington Metro Watershed District	North Saint Paul Living Street Project	The proposed 2-block street reconstruction project addresses aspects of the Kohlman Lake TMDL Implementation Plan through construction of infiltration rainwater gardens, urban trees and narrowed streets in a distributed fashion in a residential setting, achieving runoff volume reduction and pollutant reduction.	\$566,000 (RR)	\$566,000 (RR)
Washington	Middle St. Croix Watershed Management Organization	Lily Lake Stormwater Retrofit Project	This project will implement priority stormwater treatment projects identified in the Lily Lake Stormwater Retrofit Assessment Report. Implementation will reduce phosphorous inputs to Lily Lake by 9.5 lbs/yr, reduce TSS to Lily Lake by 8,566 lbs/yr and provide a volume reduction of 7.7 acre-feet/yr	\$43,400 (RR)	\$43,400 (RR)
Crow Wing	Crow Wing Soils and Water Conservation District	Catch, Clean, Circulate, Stormwater Management for Gull and Trout Lakesheds	This project will implement projects that will intercept, infiltrate, and treat runoff which will reduce phosphorus and sediment inputs into Gull and Trout Lakes.	\$136,300 (CWA)	\$136,300 (CWA)

Г

County	Applicant	Project Title	Project Abstract	Total Grant Request	Total Grant Awarded	
Polk	East Polk Soil and Water Conservation District	Sand Hill River Watershed Accelerated Erosion Area BMP's	This project would assist in the installation of 29 sediment basins in the Upper Sand Hill River Watershed.	\$281,053 (CWA)	\$281,053 (CWA)	
Carver	Carver County WMO	Reitz Lake Restoration Project	Reitz Lake's water quality will improve by installing a water retention structure, enhancing/restoring a wetland and installing several raingardens/shoreland restorations.	\$127,551 (RR/SL)	\$127,551 (RR/SL)	
Hennepin	City of Orono	Stubbs Bay Ravine Stabilization	This project will repair an eroding ravine that drains into Stubbs Bay on Lake Minnetonka. The proposed project is to regrade the ravine, install grade breaks, and stabilize it with native vegetation and shrubs.	\$183,684 (SL)	\$183,684 (SL)	
Scott	Scott Watershed Management Organization	Cedar & O'Dowd Lake Shoreline Improvements	This project will reduce phosphorus input into Cedar and O'Dowd Lakes, create habitat to improve water quality by stabilizing shoreland in the Cedar Lake Farms Regional Park, and by restoring shoreland along O'Dowd Lake.	\$30,000 (SL)	\$15,000 (SL)	
Washington	Washington Conservation District	Powers Lake Priority Subwatershed Retrofit Project	This project will implement 20 priority stormwater treatment projects within two target catchments identified in the Powers Lake Subwatershed Assessment.	\$37,632 (CWA)	\$37,632 (CWA)	
Becker	Buffalo-Red River Watershed District	Continuation of Hay Creek/Stinking Lake Sediment Reduction Project	Continue the successful efforts of erosion and sediment reduction in the Hay Creek/Stinking Lake Watershed through the installation 19 additional sediment and erosion control basins.	\$105,408 (RR)	\$105,408 (RR)	

County	Applicant	Project Title	Project Abstract	Total Grant Request	Total Grant Awarded \$37,895 (CWA)	
Chisago	Chisago Soil and Water Conservation District	Implementation of Water-Smart Best Management Practices at Schools and Libraries	This project will implement BMPs to treat stormwater runoff at public school and library facilities in Chisago County.	\$37,895 (CWA)		
Murray	Murray County	Jackson- Cottonwood- Murray West Fork Des Moines River BMP Project	Construct sediment reduction projects in the Des Moines River watershed that include a structure enhancement in Cottonwood County, a bio swale and sediment control structure in Jackson County, and a retention structure in Murray County.	\$83,064 (CWA)	\$83,064 (CWA)	
Red Lake	Red Lake Watershed District	Grand Marais Creek Cut Channel Stabilization Project	Stabilize the outlet of Grand Marais Creek to reduce the sediment carried to the Red River of the North by up to 700 tons per year.	\$662,000 (RR/SL)	\$662,000 (RR/SL)	
Washington	Washington Conservation District	Armstrong Lake Restoration - Oakdale Library Water Quality Retrofit	Oakdale Library Water Quality Retrofit project will install a large parking lot bioretention facility and multiple rain gardens to reduce phosphorus loading and improve water quality in Armstrong Lake and Wilmes Lake.	\$48,270 (CWA)	\$48,270 (CWA)	
Chisago	Chisago Soil and Water Conservation District	Stabilization of erosion concerns adjacent to public roads and rivers	This project will implement numerous BMPs to correct multiple erosion concerns occurring adjacent to two public roads (Kost Dam Trail and County Road 81), which are in close proximity to the Sunrise River.	\$89,474 (CWA)	\$89,474 (CWA)	
Cass	Cass Soil and Water Conservation District	Cass County Water Quality Enhancement and Shoreline Protection Project	This project consists of an erosion/sediment control project and two shoreline restoration and protection projects that will enhance and protect surface water quality in Cass County.	\$193,553 (CWA/SL)	\$77,862(CWA/SL)	

Table A-1: List of FY 2011 Clean Water Fund Grant Recipients CWA= Clean Water Assistance; RR= Runoff Reduction; RTA = Restoration Technical Assistance; SL = Shoreland									
County Applicant Project Title Project Abstract Total Grant Total Grant Request Awarded									
Blue Earth	Blue Earth SWCD	Blue Earth County Ravine and Stream Channel Stabilization Design Assistance	This project will facilitate the construction of up to ten projects that will significantly reduce gully, ravine, stream bank and bluff erosion and sedimentation in the Blue Earth, Le Sueur, Watonwan and Middle Minnesota River watersheds.	\$57,895 (RTA)	\$57,895 (RTA)				

LGU	MPCA SSTS Inventory Grant*	BWSR SSTS Program Enhancement Grant*	Match	Project Description
Faribault County	\$0	\$67,895	\$17,500	An accurate digital parcel database of residential land ownership would provide Faribault County a base to track SSTS permitting, compliance status and maintenance activities, and move permitting and compliance records from a paper file system to the web for 24/7 homeowner and public access.
Cass County	\$16,579	\$13,053	\$15,200	Lake inventories for septic compliance will be conducted on 236 parcels on Sylvan Lake and 284 parcels in the Lake Margaret Watershed in southwest Cass County in partnership with the municipalities of East Gull Lake and Lakeshore and townships of Fairview and Meadowbrook.
Rice County	\$0	\$80,000	\$20,000	This project will enhance the Rice County SSTS program by providing additional maintenance activities, follow-up of over 350 IPHT systems identified through inventory activities, property transfers, CUPs, and variances. In addition, funds are being requested to offer a voluntary upgrade incentive program to aid in increased enforcement.
Le Sueur County	\$350,396	\$30,612	\$409,000	This project will complete a septic system inventory of shoreland parcels on the Jefferson- German chain of lakes. A past survey showed that over 500 residents on the chain approved of having a septic inspection. There is a sewer district and a detailed septic inventory is needed.
Beltrami County	\$0	\$41,500	\$35,000	Beltrami County will utilize Clean Water Funding to expand and enhance its SSTS program through landowner education, professional workshops, creating an electronic database, staff training, and assisting other LGU's.
Todd County	\$0	\$107,263	\$56,000	Through a collaborative effort between the Todd County Board of Commissioners, county administration, Sauk River Watershed District, and lake associations, a systematic septic inventory program has begun. Four lakes with 1200 parcels total have been researched and groundtruthed for imminent health threats and will have compliance inspections completed by 2011.
Anoka County	\$0	\$30,250	\$7,961	Anoka County is submitting this application on behalf of and in partnership with the City of Columbus. The City of Columbus is applying for this grant to replace an outdated septic system pumping and monitoring computer software. The current software no longer has software support from its vendor for software changes or updates nor does it have the capability to be supported by future versions of a windows based operating system.
Totals	\$366,975	\$370,573	\$560,661	*Includes 5% admin maximum

County	Applicant	#of Imminent Health Threat Abatements	Grant Award
Pipestone	Pipestone SWCD	9	\$47,368
Martin	Martin County Planning & Zoning	17	\$223,210
Chippewa	Chippewa County Land & Resource Management	1	\$7,795
Stearns	Stearns County Environmental Services	45	\$420,285
Scott	Scott County	3	\$40,095
Big Stone	Big Stone County Environmental Services	3	\$30,928
Lincoln	Lincoln County Environmental Office	5	\$21,053
Rice	Rice County	5	\$18,947
Dodge	Dodge County Environmental Services	7	\$45,513
Pennington	Pennington County	2	\$15,789
Mille Lacs	Mille Lacs County - Land Services Department	5	\$47,959
Meeker	Meeker County	10	\$55,453
Beltrami	Beltrami County Environmental Services	1	\$6,400

County	Applicant	#of Imminent Health Threat Abatements	Grant Award
McLeod	McLeod County Environmental Services	8	\$46,000
Chisago	Chisago County Environmental Services/Zoning	9	\$47,368
Lake	Lake County	6	\$84,000
Lake of the Woods	Lake of the Woods County Land & Water Planning Office	15	\$113,158
Jackson	Jackson County	6	\$45,900
Cook	Tofte-Schroeder Sanitary Sewer District	15	\$40,000
Total		172	\$1,357,221

County	Applicant	Project Title	Project Abstract	Total Grant Request	Total Grant Awarded
Cottonwood and Jackson	Cottonwood and Jackson SWCDs	Fish Lake Outlet Mitigation Project	This project will eliminate nitrogen and fecal bacteria from all tile outlets entering Fish lake. We will use wood chip bio reactors to remove the nitrogen and a joint wastewater treatment system to remove the septic discharge. All landowners have been contacted and have agreed to proceed with the project.	\$268,000	\$255,900
Dodge	Dodge County Environmental Services	Improving Woodchip Bioreactors for Agricultural Nitrate and Phosphorus Reduction	This project involves the installation of a woodchip bioreactor on a tile-drained agricultural field, which will feature improvements in design, and monitoring scope, as compared to a previous bioreactor constructed in Dodge County in 2007. This bioreactor should demonstrate a cost-effective way for agricultural producers to reduce the nitrate level of tile discharge water, and further the understanding of how these same units can aid in phosphorus management as well.	\$30,000	\$30,000
Red Lake	Red Lake County SWCD	Red Lake Watershed District Ditch 3 & Ditch 7 Project	Red Lake County SWCD will work cooperatively with the Red Lake Watershed District (RLWD) and the landowners involved to reduce erosion, provide temporary detention and eliminate sediment deposition along the Red Lake Watershed District Ditch #3 system by installing eight side water inlet structures and along the Red Lake Watershed District Ditch #7 system by installing eight side water inlet structures in Red Lake County.	\$55,368	\$27,600

Table A-5: FY2011 Feedlot Water QualityManagement Grants

County	Applicant	#of Projects	Total BWSR Award
Anoka	Anoka Conservation District	2	\$39,946
Goodhue	Goodhue County	1	\$143,561
Winona	Winona SWCD	16	\$893,950
Lyon	Lyon SWCD	1	\$87,629
Wright	Wright SWCD	2	\$46,316
Wabasha	Wabasha County Environmental Services	2	\$128,421
Houston	Root River SWCD	1	\$59,474
Fillmore	Fillmore SWCD	7	\$457,118
Brown	Brown County	2	\$56,525
Nobles	Nobles SWCD	1	\$173,961
Роре	Pope SWCD	1	\$63,032
Olmsted	Olmsted SWCD	3	\$103,955
Winona	SE MN Technical JPB	0*	\$183,000
Total	1	39	\$2,436,888

*Technical assistance provided to assist with the installation of FY10-11 CWF Feedlot Projects in a multi-SWCD Technical Service Area

					ααΑ	endix B: Estimated	Intermediate O	utcomes					
Year Co	ounty	Awarded Organization		Impaired Water	Completed TMDL	Name of TMDL Study	TMDL Phosphorus Reduction Needed (Ib)	Estimated Phosphorus	TMDL Phosphorus Reduction (%)	TMDL Sediment Reduction Needed (T)	Estimated Sediment Reductions (T/yr)	TMDL Sediment Reduction (%)	Keeping Water on the Land (acre-ft)
No	orman and		Lower Wild Rice River (LWRR)			Lower Wild Rice River							
2010 Ma	ahnomen	Wild Rice WD	Turbidity Project	Yes	Yes	Turbidity TMDL				13176		<5	273
			Rock River Turbidity and Fecal			Rock River Turbidity and							
2011 Ro	ock	Rock SWCD	Coliform Reduction	Yes	Yes	Fecal Coliform TMDL		11.53		2502	11.53	0.5	
			Lower Otter Tail River Sediment			Lower Otter Tail River							
2011 Wi	ilkin	Wilkin SWCD	Reduction Project Phase IV Wirth Lake Outlet Modification	Yes	Yes	TMDL Wirth Lake Excessive				6800	511	7.5	
2011 He	ennepin	Bassett Creek WMO		Yes	Yes	Nutrient TMDL	48	55	100				
	•												
2011 Tra	averse	Bois de Sioux Watershed District	Mustinka River Turbidity TMDL Implementation Project	Yes	Yes	Mustinka River Turbidity TMDL		15625		2,720,186	15625	0.6	
2011 118	averse	Water siled District	Implementation Project	163	163	TWDL		15025		2,720,180	15025	0.0	
						T 10 D 10 D 1							
2010 He	ennepin	Shingle Creek	New Hope 45th Avenue Pond Improvements Project	Yes	Yes	Twin-Ryan Lakes Excessive Nutrient TMDL	667	41	6.0		10.1		
			Rock River Stream Bank										
2010 Ro		Rock SWCD	Stabilization and Turbidity Reduction	Yes	Yes	Rock River Turbidity and Fecal Coliform TMDL				7730	606	7.8	
2010 KO	JUK	ROCK SWED	Reduction	Tes	res					7730	000	7.8	
		Ramsey Washington	Maplewood Mall Stormwater										
2010 Rai	imsey	Metro WD	Infiltration Retrofit Project	Yes	Yes	Kolman Lake TMDL Clearwater River (UM	209	20	10		2.9		
						Basin) CD #44 to Lake							
			Reducing Phosphorus Loads to			Betsy: Dissolved Oxygen,							
2010 Wr	right	Clearwater WD	Lake Betsy by Protecting Willow Creek	Yes	Yes	Bacteria and Excessive Nutrient TMDL	19136	244	1.3				53.5
	Ŭ												
			North Cannon River Watershed			Lower Cannon River							
2010 Da	akota	North Cannon WMO		Yes	Yes	Turbidity TMDL	18575	717	4	29565	525	2	
	н.												
	ellow edicine,		SWCDs CWF 2010 Project for										
Lin	ncoln, and	Yellow Medicine	the Yellow Medicine Major			Yellow Medicine Fecal							
2010 Lyc	on	River SWCD	Watershed	Yes	Yes	Coliform TMDL		1021			840		
	ce, Goodhue,												
	eele and aseca	Rice SWCD	Targeted Buffer Installation in the Cannon River Watershed	Vor	Yes	Lower Cannon River	18575	6004	32	29565	5452	18	2.78
2010 Wa	uscla		the camon tivel watershed	Yes	103	Turbidity TMDL	103/3	0004	52	23303	5452	10	2.70
		Brown's Creek	Stillwater Country Club Water			Brown's Creek Biotic							
2010 Wa	ashington	Watershed District	Quality Improvements Snake River Watershed	Yes	Yes	Impairment TMDL Groundhouse River		17		547	48	9	18
Kar	inabec and	Snake River	Nutrient and Sediment			Turbidity and Bacteria							
	ille Lacs	Management Board		Yes	Yes	TMDL		221		1871	262	14	
2010 Da	akota	Dakota SWCD	Stormwater Retrofit Partnership in Dakota County	Yes	Yes	Lower Cannon River Turbidity TMDL	18575	8.35	0.05	29565	2.6	0.01	5
2010 Dd		Sakota SWCD	sakota county				103/3	0.00	5.55	23303	2.0	0.01	
			Comfort Lake - Forest Lake										
2010	16250	Comfort Lake Forest	Watershed District Cattle	Voc	Vac	Comfort Lake Forest Lake	504	255	50				
2010 Chi	nisago	Lake WD	Exclusion	Yes	Yes	Excessive Nutrient TMDL	504	255	50				

					Арр	endix B: Estimated	Intermediate O	utcomes					
Year	County	Awarded Organization	Project Title	Impaired Water	Completed TMDL	Name of TMDL Study	TMDL Phosphorus Reduction Needed (Ib)	Estimated Phosphorus	TMDL Phosphorus Reduction (%)	TMDL Sediment Reduction Needed (T)	Estimated Sediment Reductions (T/yr)	TMDL Sediment Reduction (%)	Keeping Water on the Land (acre-ft)
										124 (med flows)			
			Knife River Sediment Reduction							1460 (high			
2010	South St. Louis	South St. Louis SWCD	BMP Implementation	Yes	Yes	Knife River Turbidity TMDL			8	flows)	113	8	
			Implementing Targeted BMPs in										
2010	Multi-County	GBERBA	the Greater Blue Earth River Watershed	Yes	Yes	Lower Minnesota River Dissolved Oxygen TMDL	29667	645	2		615		
2010	india county		SWCD's Incentives and BMPs in	105	100	bibbolied bidgen mibe	23007	010	-		015		
	Redwood,		the Redwood and Cottonwood			Lower Minnesota River							
2010	Cottonwood	RCRCA	Watersheds	Yes	Yes	Dissolved Oxygen TMDL	29667	8,062	27		700		
2011	Washington	Brown's Creek Watershed District	Brown's Creek Thermal Load Reduction	Yes	Yes	Brown's Creek Biotic Impairment TMDL		4.4		547	12.7	2	3.9
												-	
			North Saint Paul Living Street										
2011	Ramsey	Metro WD	Project	Yes	Yes	Kolman Lake TMDL	209	3.6	2		0.5		3.4
2011	Carver	Carver County WMO	Reitz Lake Restoration Project	Yes	Yes	Reitz Lake	893	207	23		1		
			Jackson-Cottonwood-Murray							1	İ		
			West Fork Des Moines River			West Fork Des Moines							
2011	Murray	Murray County	BMP Project	Yes	Yes	River TMDL		288			199		
			Native Grass Cost Share and			Lower Minnesota River							
2010	Scott	Scott County	Incentives For Runoff Reduction	Yes	Yes	Dissolved Oxygen TMDL	29667	189	0.6				35
2010	Scott	Scott County	Upper Porter and Picha Creek Restorations, Scott County	Voc	Yes	Lower Minnesota River Dissolved Oxygen TMDL	29667	2690	0				
2010	Scott	Scott County Prior Lake-Spring	Spring and Prior Lake Upper	Yes	res	Spring Lake - Upper Prior	29007	2690	9				
			Watershed Stormwater Runoff			Lake Excessive Nutrient							
2011	Scott	District	Volume Reduction	Yes	No	TMDL (in draft)	1568	413	26				
			Hopkins Streambank			Ninemile Creek: Impaired							
			Stabilization and Habitat			Biota, Turbidity & Chloride							
2010	Hennepin	Nine Mile Creek WD	Restoration Project	Yes	No	TMDL (in progress)					464		
		Prior Lake-Spring	Upper Prior Lake – Targeted			Spring Lake - Upper Prior							
2011	Scott	Lake Watershed District	Stormwater BMP Retrofits & Enhancements	Yes	No	Lake Excessive Nutrient TMDL (in draft)	1568	67	4		7.6		
2011	30011	District	Kanaranzi –Little Rock	165	NO		1508	07	4		7.0		
			Watershed District Stimulus										
2010	Nobles	Nobles SWCD	Project Completion	Yes	No			1098			1098		
			Water Quality Improvement Projects for the Big Sandy Lake			Big Sandy Lake Excessive							
2010	Aitkin	Aitkin SWCD	Watershed	Yes	No	Nutrient TMDL (in draft)	12494	35.5	0.30		21.21		0.03
			Whiskey Creek Water Quality										
2010	Wilkin		Improvement/Sediment Reduction Project	Yes	No	Red River Turbidity TMDL (in progress)					913.5		
2010			Reddetion roject	105	110	(in progress)					515.5		
			Reducing turbidity using natural										
2010			channel management in the	N		Minnesota River Turbidity							
2010	Blue Earth	Blue Earth SWCD	LeSueur River Benton SWCD Animal Waste	Yes	No	TMDL (in progress) Little Rock Creek Biotic					4811	1	
	1		Management and Irrigation			Impairmentn TMDL (in			1				
2010	Benton	Benton SWCD	Water Management	Yes	No	progress)		1750					133
	1	Bassett Creek	Presents Creatly and Diverse 11						1				
	1	Watershed Management	Bassett Creek and Plymouth Creek Stream Stabilization			Medicine Lake TMDL (in			1				
2010	Hennepin	Commission	Projects	Yes	No	progress)	1287	396	31		138		0.62
			Utica Ravine Stabilization,			Credit River Turbidty TMDL							
2010	Hennepin	City of Savage	Savage Minnesota	Yes	No	(in progress)					50		
2010	Pennington	Pennington SWCD	Erickson Group Streambank Stabilization	Yes	No	Thief River TMDL (in progress)		137			119		
2010	. chinigton	- changeon 5 web	otaomization			p. 05. 0331			1	1		1	
	1		Nobles County Conservation						1				
2010	Nobles	Nobles SWCD	Structural Practices	Yes	No			205			205		

number number<		Annondix PL Estimated Intermediate Outcomes												
Image: section of the sectio								TMDL Phosphorus	Estimated Phosphorus		Reduction	Estimated Sediment Reductions	TMDL Sediment	Keeping Water on the
No. Normal Matrix	Year	County	Organization	Project litie	water	Completed TIVIDL		Reduction Needed (Ib)	Reductions (ib/yr)	Reduction (%)	Needed (1)	(1/yr)	Reduction (%)	Land (acre-ft)
Data Bending Volumined Inducers Result of Particular Particular Distribution Control Victor Data Particular Distribution Control Victor Distribution Control				Minneola Townshin Water										
2010 Goodhue Boodhue 3VCD Frakeword Frieder Streep Schwart 2000 Yes No progress 2000 Since														
Display Sevent Sevent Success Surg Sevent County Water Guilly Ves No. Prome E Proc Sevent Display County Water Guilly Ves No. Prome Sevent Display County Water Guilly Ves No. <td>2010</td> <td>Goodhue</td> <td>Goodbue SWCD</td> <td></td> <td>Voc</td> <td>No</td> <td></td> <td></td> <td>301</td> <td></td> <td></td> <td>301</td> <td></td> <td>5.3</td>	2010	Goodhue	Goodbue SWCD		Voc	No			301			301		5.3
Normal Steven SCO Steven SCO<	2010	doodinac	ecounter price	Ennoncement roject	100	110			501			501		5.5
2010 Stevens S				Stevens County Water Quality										
2010 Jerbune Shebune SWCD 2010 land Treatment Projects Yes No Bit Provide Multiple Impairment MUL (in progens) 360 360 360 360 2010 Proge Streps SWCD Stremouter Multiplion Froject Yes No Shippe Creat Low 514 514 514 514 2010 Hennegin Shippe Creat Low Shippe Creat Low Shippe Creat Low 514 514 514 2011 Hennegin Shippe Creat Low Shippe Creat Low Shippe Creat Low 514 514 514 2011 Hennegin Shippe Creat Low Shippe Creat Low Shippe Creat Low 514 514 514 2011 Hennegin Shippe Creat Low Shippe Creat Low Shippe Creat Low 514 514 514 2011 Hennegin Shippe Creat Low Shippe Creat Low Shippe Creat Low 514 514 514 2011 Berlon Detto King Hennitow Yes No Hind King 514 514 514 2011 Berlon Berlon Detto King Hennitow Yes No Hind King 514 515 2011 Berlon Berlon Berlon Shippe Creat Low No Final Hennito	2010	Stevens	Stevens SWCD		Yes	No								
2010 Sharbarre Memory MC Transmitting for the second bar / and the second bar /														
Data Page Page State St				Sherburne SWCD 2010 Land			Impairment TMDL (in							
Dame Page Page Page Page Page State State <thstate< th=""> State State<</thstate<>	2010	Sherburne	Sherburne SWCD	Treatment Projects	Yes	No	progress)		360			398		0.674
Dame Page Page Page Page Page State State <thstate< th=""> State State<</thstate<>														
Single Creek Restaration, 1-94 Single Creek Restaration, 1-94 No Single Creek Restaration, 1-94 No Biolic TMOL (in progress) No Single Creek Restaration, 1-94 No Single Creek Restaration, 1-94 No Single Creek Restaration, 1-94 Single C														
Base of the section of the sectin seccond the section of the section of the section of t	2010	Pope	Pope SWCD	Stormwater Mitigation Project	Yes	No			514			603		
2010 Hendegin Single Creek Io CR 10, Danokyn Carler Yes No Bolt: TMDE (in gragess) Images (in gragras) <thimages (i<="" td=""><td></td><td></td><td></td><td></td><td></td><td></td><td></td><td></td><td></td><td></td><td></td><td></td><td></td><td></td></thimages>														
Bed Lake Bed Lake Bride Sublication for Gride Stabilization for Bettom First River TMDL (in progress) First River River River River First River River River River First River River River River River River River River River River River R	2010	Honnonin	Shingle Creek		Voc	No						1.25		
Bartol Bartolaw Waterhee Reduction of sedimentation in District Thief River MUQ (in Progress) Thief River MUQ (in Progress) Image from the first first for the Rock regulation of sedimentation in progress) Image from the first first for progress) Image from the first for progress)	2010	пепперіп	Shingle Creek		res	UNI	BIOLIC TIVIDE (In progress)	1	+	1	+	1.35	1	
2011 Bed Lake Obside the Their River Yes No progress) Impairment TMDL [in pairment TMDL [in pairm			Red Lake Watershod				Thief River TMDL (in				1			
Zonta Benton WCD Liftle Rock Impaired Waters Ves No Utilite Rock Residue Zat Zat <thzat< th=""> Zat Zat <thza< td=""><td>2011</td><td>Red Lake</td><td></td><td></td><td>Yes</td><td>No</td><td></td><td></td><td></td><td></td><td></td><td>419</td><td></td><td></td></thza<></thzat<>	2011	Red Lake			Yes	No						419		
2011 Renon Reno mark Little Rock impaired Waters Yes No progress) 24.0 Process Pro	2011	Neu Eake	District		103	110					1	415		
2011 Benton Benton Succord Kodef Ves No progress) 244 Code Code 287 2011 Nobles Nobles Langeth Family Lake Ochedal Shoreline Improvement Project ves No Improvement Project 475 Improvement Project 475 2011 Mover Cedar River Codar River Restoration ves No Improvement Project 475 Improvement Project 475 2011 Mover Modef Portione de Terre River Prome de Terre River Practice (BMP) Initiative ves No Portione de Terre River Turbindity TMDL (in progress) Improvement Project Ves No Sack River Chain Clabe Improvement Project 440 2011 Grant Rever Association Practice (BMP) Initiative Ves No Sack River Chain Clabe Saccssive Nutrient TMD				Little Rock Impaired Waters										
Nobles Nobles SWCD Lageth Family (Lake Orbeda) shoreline improvement Project Dobins Creek Watershed Shoreline improvement Project Dobins Creek Watershed Shoreline improvement Project Watershed District No 475 475 2011 Mower Cedar River Watershed District Dobins Creek Watershed Reduction Yes No 120 937 2011 Grant Perme De Terre River Association Perme de Terre River Turbidity TMDL (in Projects) Perme de Terre River Turbidity TMDL (in Projects) Perme de Terre River Turbidity TMDL (in Projects) 937 2011 Sauk River Sauk River Stormwater Runoff Reduction and Aparian (un tradiction Project Yes No Perme de Terre River Turbidity TMDL (in progress) 322 5440 2011 Stearrs Sauk River Stormwater Runoff Reduction Project Yes No Thief River TMDL (in progress) 322 5440 2011 Pennington Pennington SWCD Initiative Yes No Thief River TMDL (in progress) 310 488 2011 St. Louis South St. Louis SWCD Stream Restoration Projects Yes No Final River TMDL (in progress) 5130 488 2011 <td>2011</td> <td>Benton</td> <td>Benton SWCD</td> <td></td> <td>Yes</td> <td>No</td> <td></td> <td></td> <td>244</td> <td></td> <td></td> <td>287</td> <td></td> <td></td>	2011	Benton	Benton SWCD		Yes	No			244			287		
2011 Nobles Nobles Sweether Obtoins Greek Watershed Yes No And														
2011 Nobles Nobles Sweether Obtoins Greek Watershed Yes No And				Langeath Family (Lake Ochoda)										
Cedar River Dobbins Creek Watershed Yes No 180 337 2011 Mower Watershed District Restoration Yes No Pomme de Terre River 180 337 2011 Grant Pomme De Terre Pomme de Terre River Pomme de Terre River Turbidity TMDL (in progress) Image: Succession River Association Practice (BMP) Initiative Yes No progress) 392 Image: Succession River Association Sauk River River River Association Sauk River River River Association Sauk River Chain of Lake Excessive Mutrient TMDL (in progress) 392 Image: Successive Mutrient TMDL (in progress) Sauk River River River Association Sauk River River River Association Sauk River River River River Association Sauk River	2011	Nobles	Nobles SWCD		Voc	No			475			475		
2011 Mover Watershed District Restoration Yes No 120 120 00 937 2011 Grant Porme De Terre Porme de Terre River Porme de Terre River River River Porme de Terre River	2011	NODIES			163	NO			475			475		
2011 Grant Pomme be Terre Niver Association Pomme de Terre River Practice (MP) Initiative Pomme de Terre River Turbidity TMDL (in progress) Pomme de Terre River Turbidity TMDL (in progress) 2011 Stearns Sauk River Sauk River Sauk River Stormwater Runoff Restoration Project Sauk River Chain of Lake Excessive Nutrient TMDL 392 5440 2011 Stearns Watershed District Restoration Project Yes No Thief River TMDL (in progress) 392 5440 2011 Pennington Pennington SWCD Initiative Yes No Thief River TMDL (in progress) 5130 488 2011 St. Louis South St. Louis SWCD Initiative Yes No Progress) 5130 488 2011 St. Louis South St. Louis SwCD Initiative Yes No Progress) 5130 488 2011 Kittson Two Rivers Lake of the Woods Bostic and Zippel Watershed Yes No 6424 400 2011 Woods Conservation District Yes No Fees 677 70 121 2011 Hennepin City of St. Louis Park Meander - St. Louis Park Yes No 677 70 2011 Hennepin	2011	Mower			Yes	No			180			937		
2011 Grant Pomme De Terrer Watershed Best Management River Association Yes No Turbidity TMDL (in progress) Image: Character (LMP) Initiative Yes No 2011 Stearns Sauk River Sauk River Stormwater Runoff Reduction and Righanian Kest Stormwater Runoff Reduction and Righanian Yes No Sauk River Chain of Lake Excessive Nutrient TMDL 392 Sauk Sauk 2011 Stearns Watershed District Restoration Project Yes No (in progress) 392 Sauk Sauk 2011 Stearns Watershed District Restoration Project Yes No Thief River TMDL (in progress) 392 Sauk Sauk 2011 Stearns South St. Louis South St. Conson Watershed Minuff Lake of the Woods South St. Louis South St. Conson Watershed Minuff Stabilization and Water Yes No Final Anti-Stabilization And Water Final Anti-Stabiliation And Water	2011	inowei	Watershed Bistrice	nestoration	100	110			100			557		
Porme De Terrer Watershed Best Management Yes No Drogress) Progress) Progress 2011 Grant River Association Practice (BMP) Initiative Yes No Sauk River Chain of Lake Excessive Nutrient TMDL 392 Sauk Sauk 2011 Stearns Watershed District Restoration Project Yes No (in progress) 392 Sauk Sauk 2011 Stearns Watershed District Restoration Project Yes No (in progress) 392 Sauk Sauk 2011 Pennington Pennington SWCD Initiative Yes No Thief River TMDL (in progress) Sauk Sau				Pomme de Terre River			Pomme de Terre River							
2011 Stearns Sauk River Sauk River Stormwater Runoff Reduction and Riparian Restoration Project Yes No Sauk River Chain of Lake Excessive Nutrient TMDL (In progress) 392 5440 2011 Pennington Pennington SWCD Judicial Ditch #30 & #18 Buffer Initiative Yes No Thief River TMDL (in progress) 392 5440 2011 Pennington Pennington SWCD Judicial Ditch #30 & #18 Buffer Initiative Yes No progress) 5130 488 2011 St. Louis South St. Louis SWCD Stream Restoration Project Yes No progress) 5130 488 2011 St. Louis South St. Louis SWCD Stream Restoration Project Yes No progress) 5440 2011 Kittson Watershed District Reduction Project Yes No progress) 5424 400 2011 Kittson Watershed District Reduction Project Yes No 70 121 2011 Todd Soil & Water Swan River Headwaters Clean Ves No 677 70 2011 Todd Conservation District Watershed Yes No 150 70 2011 Hennepin City of St. Louis Park <			Pomme De Terre				Turbidity TMDL (in							
2011 Stearns Sauk River Reduction and Riparian Restoration Project Yes No Excessive Nutrient TMDL (in progress) 392 Second 540 2011 Pennington Pennington SWCD Indicial Ditch #30 & #18 Buffer Initiative Yes No Thief River TMDL (in progress) Silon 488 2011 Pennington Pennington SWCD Initiative Yes No Thief River TMDL (in progress) Silon 488 2011 St. Louis South St. Louis SWCD Stream Restoration Projects Yes No Miller Creek Temperature and Lack of Cold Water Assemblage TMDL (in progress) Silon 488 2011 Kittson Two Rivers Watershed District Lake Bronson Watershed Runoff Reduction Project Yes No Ferne 6424 400 400 2011 Lake of the Woods I and Water Shed District Bostic and Zippel Watershed Stabilization and Water Retention Project Yes No Ferne Forne For	2011	Grant	River Association	Practice (BMP) Initiative	Yes	No	progress)							
2011 Stearns Stak River Reduction and Riparian Yes No Excessive Nutrient TMDL 392 Model 5440 2011 Stearns Watershed District Restoration Project Yes No (in progress) 392 Model 5440 2011 Pennington Pennington SWCD Initiative Yes No Thief River TMDL (in progress) 5130 Stable 488 2011 Pennington SWCD Initiative Yes No Miller Creek Temperature and Lack of Cold Water and Lack of Cold Water Assemblage TMDL (in progress) 5130 Model 488 2011 Stubits South St. Louis SWCD Istem Restoration Project Yes No Progress) 5130 Model 400 2011 Kitson Watershed District Restoration Project Yes No Progress) 5130 Model 400 400 2011 kitson Watershed District Restoration Project Yes No Progress) 70 Model 121 2011 Kitson Lake of the Woods Stabilizatotion and Water Science Yes														
2011 Stearns Watershed District Restoration Project Yes No (in progress) 392 (in progress) 5440 2011 Pennington Pennington Pennington SVCD Judical Ditch #30 & #18 Buffer Yes No Thief River TMDL (in progress) S130 Image: Signal				Sauk River Stormwater Runoff			Sauk River Chain of Lake							
2011 Pennington Pennington SWCD Judicial Ditch #30 & #18 Buffer Initiative Yes No Thief River TMDL (in progress) 5130 488 2011 St. Louis South St. Louis SWCD Miller Creek Urban Trout Miller Creek Urban Trout Miller Creek Urban Trout Assemblage TMDL (in progress) 5130 488 2011 St. Louis South St. Louis SWCD Stream Restoration Projects Yes No Progress) 6424 400 2011 Kittson Watershed District Reduction Project Yes No 6424 400 2011 Lake of the Soil and Water Bostic and Zippel Watershed Stabilization and Water Yes No 70 121 2011 Todd Soil & Water Swan River Headwaters Clean Water Fund Yes No 677 70 2011 Todd Conservation District Water Fund Yes No 677 70 2011 Todd Conservation District Water Fund Yes No 677 70 2011 Hennepin City of St. Louis Park Meander - St. Louis Park Yes No 150 150			Sauk River	Reduction and Riparian			Excessive Nutrient TMDL							
2011 Pennington Pennington SWCD Initiative Yes No progress) 5130 488 2011 Sr. Louis South St. Louis SWCD Miller Creek Urban Trout Assemblage TMDL (in Image: South St. Louis SWCD Stream Restoration Project Yes No progress) Image: South St. Louis SWCD Stream Restoration Project Yes No progress) Image: South St. Louis SWCD Stream Restoration Project Yes No Image: South St. South St. Louis SWCD Stream Restoration Project Yes No Image: South St. Reduction Project Yes No Image: South St. Reduction Project Yes No Image: South St. S	2011	Stearns	Watershed District	Restoration Project	Yes	No	(in progress)		392			5440		589
2011 Pennington Pennington SWCD Initiative Yes No progress) 5130 488 2011 Sr. Louis South St. Louis SWCD Miller Creek Urban Trout Assemblage TMDL (in Image: South St. Louis SWCD Stream Restoration Project Yes No progress) Image: South St. Louis SWCD Stream Restoration Project Yes No progress) Image: South St. Louis SWCD Stream Restoration Project Yes No Image: South St. South St. Louis SWCD Stream Restoration Project Yes No Image: South St. Reduction Project Yes No Image: South St. Reduction Project Yes No Image: South St. S														
2011 Pennington Pennington SWCD Initiative Yes No progress) 5130 488 2011 Sr. Louis South St. Louis SWCD Miller Creek Urban Trout Assemblage TMDL (in Image: South St. Louis SWCD Stream Restoration Project Yes No progress) Image: South St. Louis SWCD Stream Restoration Project Yes No progress) Image: South St. Louis SWCD Stream Restoration Project Yes No Image: South St. South St. Louis SWCD Stream Restoration Project Yes No Image: South St. Reduction Project Yes No Image: South St. Reduction Project Yes No Image: South St. S														
2011 St. Louis South St. Louis SWCD Stream Restoration Projects Yes No 2011 St. Louis South St. Louis SWCD Stream Restoration Projects Yes No 2011 Kittson Watershed District Reduction Project Yes No 2011 Kittson Watershed District Reduction Project Yes No 2011 Kittson Watershed District Reduction Project Yes No 2011 Lake of the Woods Bostic and Zippel Watershed Stabilization and Water 6424 400 2011 Woods Conservation District Yes No 70 121 2011 Todd Soil and Water Swan River Headwaters Clean Yes No 677 70 2011 Hennepin City of St. Louis Park Yes No 150 150 150	2011				N				5400			100		
2011 St. Louis South St. Louis SWCD Stream Restoration Projects Yes No progress)	2011	Pennington	Pennington SWCD	Initiative	Yes	NO			5130			488		
2011 St. Louis South St. Louis SWCD Miller Creek Urban Trout Yes No Assemblage TMDL (in progress) Image: Conservation Project Mo Mo 2011 Kittson Watershed District Reduction Project Yes No Image: Conservation Project Yes Image: Conservation Project Yes No Image: Conservation Pro														
2011 St. Louis South St. Louis SWCD Stream Restoration Projects Yes No progress) Image: Conservation Project Propriod Project Proproject Proprid Project P				Miller Creek Urban Trout										
Z011 Two Rivers Watershed District Lake Bronson Watershed Runoff Reduction Project Yes No 6424 400 2011 Lake of the Woods Lake of the Woods Bostic and Zippel Watershed Stabilization and Water Bostic and Zippel Watershed Stabilization and Water No 6424 400 2011 Woods Conservation District Retention Project Yes No 70 121 2011 Todd Soil a, Water Swan River Headwaters Clean Conservation District Yes No 677 70 121 2011 Todd Conservation District Water Fund Yes No 677 70 70 2011 Hennepin City of St. Louis Park Minnehaha Creek Stream Meander - St. Louis Park Yes No 150 150 150	2011	St. Louis	South St. Louis SWCD		Yes	No								42.5
2011 Kittson Watershed District Reduction Project Yes No 6424 400 Lake of the 2011 Lake of the Woods Soil and Water Bostic and Zippel Watershed Stabilization and Water Soil and Water Soil and Water Stabilization and Water Pres No 70 121 121 2011 Yoods Todd Soil & Mater Swan River Headwaters Clean Vater Fund Yes No 577 570 70										1	1			
2011 Lake of the Woods Soil and Water Conservation District Bostic and Zippel Watershed Stabilization and Water Retention Project No 70 121 2011 Todd Soil & Water Conservation District Swan River Headwaters Clean Water Fund Yes No 677 70 2011 Todd Conservation District Water Fund Yes No 677 70 2011 Hennepin City of St. Louis Park Meander - St. Louis Park Yes No 150 150 Elk River Watershed Elk River Watershed Pollution Elk River Multiple Impairment TMDL (in Elk River Multiple 150 150	2011	Kittson			Yes	No			6424			400		
Lake of the Woods Soil and Water Conservation District Stabilization and Water Retention Project Yes No 70 121 2011 Todd Conservation District Retention Project Yes No 70 121 2011 Todd Conservation District Swan River Headwaters Clean Water Fund Yes No 677 70 70 2011 Hennepin City of St. Louis Park Elk River Watershed Minnehaha Creek Stream Meander - St. Louis Park Yes No 150 150 150														
2011 Woods Conservation District Retention Project Yes No 70 121 2011 Todd Swan River Headwaters Clean Conservation District Swan River Headwaters Clean Vater Fund No 677 70 70 2011 Todd Conservation District Water Fund Yes No 677 70 2011 Hennepin City of St. Louis Park Minnehaha Creek Stream Meander - St. Louis Park Yes No 150 150 Elk River Watershed Elk River Watershed Pollution Elk River Multiple Impairment TMDL (in Elk River Multiple 150 150				Bostic and Zippel Watershed										
2011 Todd Soil & Water Swan River Headwaters Clean Yes No 677 70 2011 Todd Conservation District Water Fund Yes No 677 70 2011 Hennepin City of St. Louis Park Meander - St. Louis Park Yes No 150 100 Elk River Watershed Elk River Watershed Elk River Watershed Pollution Elk River Multiple 150 100		Lake of the												
2011 Todd Conservation District Water Fund Yes No 677 70 2011 Hennepin City of St. Louis Park Minnehaha Creek Stream Yes No 150 150 150 2011 Hennepin City of St. Louis Park Meander - St. Louis Park Yes No 150 150 150	2011	Woods	Conservation District	Retention Project	Yes	No			70		l	121		
2011 Todd Conservation District Water Fund Yes No 677 70 2011 Hennepin City of St. Louis Park Minnehaha Creek Stream Yes No 150 150 150 2011 Hennepin City of St. Louis Park Meander - St. Louis Park Yes No 150 150 150														
2011 Todd Conservation District Water Fund Yes No 677 70 2011 Hennepin City of St. Louis Park Minnehaha Creek Stream Yes No 150 150 150 2011 Hennepin City of St. Louis Park Meander - St. Louis Park Yes No 150 150 150			1								1			
2011 Todd Conservation District Water Fund Yes No 677 70 2011 Hennepin City of St. Louis Park Minnehaha Creek Stream Yes No 150 150 150 2011 Hennepin City of St. Louis Park Meander - St. Louis Park Yes No 150 150 150			Todd Soil & Water	Swan River Headwaters Clean										
Z011 Hennepin City of St. Louis Park Meander - St. Louis Park Yes No 150 150 Elk River Watershed Elk River Watershed Elk River Watershed Elk River Multiple Impairment TMDL (in Impairment TMDL	2011	Todd			Yes	No			677			70		
Elk River Watershed Pollution Elk River Multiple Impairment TMDL (in														
Elk River Watershed Elk River Watershed Pollution Impairment TMDL (in	2011	Hennepin	City of St. Louis Park	Meander - St. Louis Park	Yes	No	1	1	150		1		1	
			1				Elk River Multiple							
2011 Sharburna Association Loading Reduction Project Vas No. progress) 621														
2022 ane pointe resource in reading readman reading readman reading readman reading readman reading readman re	2011	Sherburne	Association	Loading Reduction Project	Yes	No	progress)		621					
							L				1			
Buffalo-Red River Wolverton Creek Restoration Red River Turbidity TMDL	2011	C 1.							50.000		1	54005		
2011 Clay Watershed District and Sediment Reduction Project Yes No (in progress) 59480 51995 Chisago Soil and Chisago Soil and Chisago Lakes Nutrient Chisago Lakes Nutrient 51995	2011	сіау			res	NO	(in progress) Chisago Lakes Nutrient		59480		+	51995		
Water Conservation Retroft Assessment Best Impairment TMDL (in														
2011 Chisago District Management Practices Yes No progress) 27.5 10	2011	Chisago			Yes	No			27.5			10		13

	Appendix B: Estimated Intermediate Outcomes												
Year	County	Awarded Organization	Project Title	Impaired Water	Completed TMDL	Name of TMDL Study	TMDL Phosphorus Reduction Needed (Ib)	Estimated Phosphorus	TMDL Phosphorus Reduction (%)	TMDL Sediment Reduction Needed (T)	Estimated Sediment Reductions (T/yr)	TMDL Sediment Reduction (%)	Keeping Water on the Land (acre-ft)
		Buffalo-Red River	Upper South Branch BMP			Red River Turbidity TMDL							
2011	Clay	Watershed District	Strategic Implementation Plan	Yes	No	(in progress)		16			16		
		Scott Watershed	Sand Creek & Prior Lake/Spring			Sand Creek Multiple							
		Management	Lake Watersheds Wetland			Impairments TMDL (in							
2011	Scott	Organization	Restoration Project	Yes	No	progress)		3000			216		400
			Halvorson Streambank			Thief River TMDL (in							
2011	Pennington	Pennington SWCD	Restoration	Yes	No	progress)		81			70		
			Elim Creek Restoration Through			p8,		-					
			Aging Sediment Retention			Nejamdi River Turbidity							
2011	Carlton	Carlton SWCD	Structure Removal	Yes	No	TMDL (in progress)					304		
			St. Croix River escarpment gully			Lake St. Croix Excessive							
2011	Chicago	Chicago SWCD	stabilization inventory and outreach program	Voc	No	Nutrient TMDL (In					1		
2011	Chisago	Chisago SWCD	Outreach program Campbell Creek Phosphorus and	Yes	No	progress)					1	1	
			Sedimentation Reduction										
2011	Becker	Becker SWCD	Project	Yes	No			157			136		
		Middle St. Croix	Lily Lake Stormwater Retrofit										
2011	Washington	WMO	Project	Yes	No			9.5			4.3		7.7
2011	Polk	East Polk SWCD	Sand Hill River Watershed Accelerated Erosion Area BMP's	Voc	No			21.2			18.4		
2011	PUIK	East POIK SWCD	ACCELETATED ELOSION ALEA BIVIP'S	Tes	NU			21.2			10.4		
2011	Hennepin	City of Orono	Stubbs Bay Ravine Stabilization	Yes	No			31.8			27.7		
			Cedar & O'Dowd Lake Shoreline										
2011	Scott	Scott WMO	Improvements	Yes	No			11					
			Continuation of Hay										
2014	N	Buffalo-Red River	Creek/Stinking Lake Sediment	V				472			240		
2011	Becker	Watershed District	Reduction Project	Yes	No			172			240		
		Chisago Soil and	Implementation of Water-Smart			Lake St. Croix Excessive							
		Water Conservation	Best Management Practices at			Nutrient TMDL (In							
2011	Chisago	District	Schools and Libraries	Yes	No	progress)		4.8			1.1		2
		Red Lake Watershed	Grand Marais Creek Cut			Red River Turbidity TMDL							
2011	Red Lake	District	Channel Stabilization Project	Yes	No	(in progress)					700		
						(p. 28. 222)							
		Chisago Soil and	Stabilization of erosion concerns			Lake St. Croix Excessive							
		Water Conservation	adjacent to public roads and			Nutrient TMDL (In							
2011	Chisago	District	rivers	Yes	No	progress)	-	244			275	-	
			Blue Earth County Ravine and Stream Channel Stabilization			Lowo Minnosota Turdiditu							
2011	Blue Earth	Blue Earth SWCD	Design Assistance	Yes	No	Lowe Minnesota Turdidity TMDL (in progres)							
	Line Lotti	2.30 2010/00/00	Randy Miskowic Shoreline				1	1	1	1	t	1	1
			Restoration and Accelerated										
	Mille Lacs and		Nutrient and Manure										
2010	Benton	Mille Lacs SWCD	Management Planning	No	No			30	l	l	<u> </u>		
2010	Backer	Deligan River	Rice Lake Wetland Nutrient	No	No			5027			1		860
2010	Becker	Pelican River	Reductions Recharge! Restoring Natural	No	No	+	<u> </u>	3027	<u> </u>	1	 	+	860
		1	Hydrology to Crow Wing County								1		
2010	Crow Wing	Crow Wing SWCD	Urban Communities	No	No			20			4		15
			Protecting Ramsey County's										
	L		Drinking Water Supply								1		
2011	Ramsey	District	Management Areas Verdi Wellhead Protection Area	No	No						<u> </u>		
2011	Lincoln	Lincoln SWCD	Verdi Wellhead Protection Area Project - 2011	No	No			235			165		
-011	LINCOIN	2	Accelerated Erosion Control			1	1		1	1		1	
		Red Lake County	Projects in the Red Lake River								1		
2011	Red Lake	SWCD	Watershed	No	No						1500		
1 -			Winona County Well Sealing						I			1	
2011	Winona	Winona County	Cost share Project	No	No			L	L				

					۸որ	endix B: Estimate	d Intermediate O	itcomes					
Year	County	Awarded Organization	Project Title	Impaired Water	Completed TMDL	Name of TMDL Study	TMDL Phosphorus Reduction Needed (Ib)	Estimated Phosphorus	TMDL Phosphorus Reduction (%)	TMDL Sediment Reduction Needed (T)	Estimated Sediment Reductions (T/yr)	TMDL Sediment Reduction (%)	Keeping Water on the Land (acre-ft)
Tear	county	Organization	Protecting Groundwater by	water	completed INDE	Name of TNIDE Study	Reduction Needed (ib)	Reductions (ID/ yr)	Reduction (78)	Needed (1)	(1/91)	Reduction (76)	Land (acre-it)
			Assisting Oronoco Residents in										
2011	Olmsted	Olmsted SWCD	Well Sealing	No	No								
			East Otter Tail Groundwater										
2011	Otter Tail	East Otter Tail SWCD	Protection Project	No	No								
			Isanti County Native Grass/										
		Isanti County Zoning	Stormwater BMP										
2011	Isanti	Department	Demonstration Project	No	No			202			337		
			Accelerated Streambank &										
		Red Lake County	Shoreland Projects in the										
2011	Red Lake	SWCD	Clearwater River Watershed.	No	No						300		
			The Ralph Engelstad Arena										
2011	Pennington	Pennington SWCD	Raingarden Project	No	No			19.5			2738		
			Cedar and Farm Island Lakes,										
2011	Aitkin	Aitkin SWCD	Reversing the Downward Trend	No	No			6.28			1.3		
			Schwanz Lake Direct-Drainage										
			Targeted Neighborhood Runoff-										
2010	Dakota	Gun Club WMO	Reduction Project	No	No			12.2			2.2		12.2
			Go Blue! Diamond Lake										
2010	Hennepin	WD	Community Makeover 2010	No	No			3.3					4.85
2010	C 1	C1	Pine Edge Dairy: installation of										
2010	Stearns	Stearns SWCD	waste storage facility	No	No								
			Green Infrastructure for the										
2010	Ramsey	Capitol Region WD	Central Corridor Light Rail Transit (CCLRT)	No	No			83			20		65
2010	Ramsey	Capitol Region WD	Transit (CCLRT)	NO	No			83			20		60
			Aladdin Street Bio-Infiltration										
2010	Ramsey	Grass Lake WMO	Basin Retrofit Installation	No	No			2.5			0.44		2.6
2010	Aitkin, Mille	Grass take wivio	basin rectone instantation	140	110			2.5			0.44		2.0
	Lacs and Crow		Implementation Projects for the										
2010	Wing	Aitkin SWCD	Mille Lacs Lake Watershed	No	No			18.315			5.69		0.064
	Ŭ												
			Watershed Based Infiltration										
2010	Stearns	Stearns SWCD	For Middle Spunk Lake	No	No			6.3			0.95		0.15
			Enhanced Shoreline Restoration,										
			Infiltration and Protection									1	
2010	Stearns	Stearns SWCD	Program	No	No			460			344		0.09
		Crow Wing Soil and Water Conservation	Catch, Clean, Circulate,										
2011	Crow Wing	District	Stormwater Management for Gull and Trout Lakesheds	No	No			7.6			0.27	1	0.6
2011	Crow wing	District	Gun dhu mout Lakesheus	110	NU	1		7.0	1	1	0.27	1	0.0
		Washington	Powers Lake Priority									1	
2011	Washington		Subwatershed Retrofit Project	No	No			11.2					10.2
		conscivution District	Armstrong Lake Restoration -									1	10.2
		Washington	Oakdale Library Water Quality									1	
2011	Washington	Conservation District	Retrofit	No	No			10					55
			Cass County Water Quality						1			1	
		Cass Soil and Water	Enhancement and Shoreline									1	
2011	Cass	Conservation District		No	No	1		10			10		

Appendix C: Comparison of Estimated Number of Non-compliant SSTS by County to Projects Funded									
		Calculated #	Calculated # of	CWF SSTS Projects in FY	CWF SSTS Projects in FY				
Jurisdiction	Total # SSTS	of Failing	ІТРН	2010	2011				
Aitkin County	14,103	1,551	141						
Anoka County	200	20	-						
Becker County	-	-	-						
Beltrami County	8,076	-	-		1				
Benton County	5,214	1,564	261						
Big Stone County	1,661	399	133		3				
Blue Earth County	6,014	2,045	1,022						
Brown County	2,302	645	645						
Carlton County	7,400	1,480	444						
Carver County	4,297	1,117	602						
Cass County	21,543	4,309	431	62					
Chippewa County	2,227	156	1,136		1				
Chisago County	7,450	1,863	0	8	9				
Clay County	2,904	581	290						
Clearwater County	3,350	1,843	168						
Cook County	4,351	1,305	218		15				
Cottonwood County	1,632	196	783						
Crow Wing County	17,708	1,919	159	3					
Dakota County	1,045	79	21						
Dodge County	2,841	-	-	6	7				
Douglas County	5,060	708	51						
Faribault County	2,112	21	891						
Fillmore County	3,788	189	114						
Freeborn County	3,981	1,592	836	10					
Goodhue County	5,210	1,824	1,303						
Grant County	1,055	200	106						
Hennepin County	-	-	-						
Houston County	55	15	11						
Hubbard County	17,570	4,423	354						
Isanti County	8,803	1,232	88						
Itasca County	15,558	4,201	467						
Jackson County	3,277	1,966	-		6				
Kanabec County	6,535	1,307	-						
Kandiyohi County	6,846	2,396	342						
Kittson County	980	245	-						
Koochiching County	1,951	1,346	195						
Lac qui Parle County	1,792	627	-						
Lake County	5,248	577	420		6				
Lake of the Woods	2,650	265	27		15				
Le Sueur County	7,122	1,424	1,424						
Lincoln County	1,788	903	376		5				

by County to Projects Funded CWF SSTS CWF SSTS										
	T . I. I. W. COTO	Calculated #	Calculated # of	Projects in FY	•					
Jurisdiction	Total # SSTS	of Failing	ITPH	2010	2011					
Lyon County	2,300	759	115							
Mahnomen County	-	-	-							
Marshall County	2,800	1,120	280							
Martin County	2,400	408	408		17					
McLeod County	4,108	1,643	1,027	4	8					
Meeker County	5,550	1,554	1,055	21	10					
Mille Lacs County	5,619	1,405	562		5					
Morrison County	9,658	2,415	483							
Mower County	3,631	2,179	363							
Murray County	1,115	100	479	9						
Nicollet County	2,656	452	797							
Nobles County	2,182	873	436							
Norman County	1,161	116	58							
Olmsted County	4,140	869	207							
Otter Tail County	23,050	5,763	1,153							
Pennington County	1,200	180	24		2					
Pine County	4,897	1,959	1,224							
Pipestone County	1,371	137	823	8	9					
Polk County	6,000	900	120							
Pope County	6,012	1,503	-							
Ramsey County	1,798	-	-							
Red Lake County	833	8	8							
Redwood County	2,550	1,020	510							
Renville County	2,486	497	945							
Rice County	7,153	1,288	1,574	5	5					
Rock County	1,305	548	261							
Roseau County	3,925	-	-							
Scott County	9,143	1,737	91		3					
Sherburne County	13,559	1,627	136							
Sibley County	2,606	365	886							
St. Louis	32,086	11,872	963							
Stearns County	16,436	2,794	329		45					
Steele County	3,028	908	606							
Stevens County	1,182	24	355							
, Swift County	3,969	1,985	1,072							
Todd County	8,278	2,070	828							
Traverse County	846	152	42							
Wabasha County	3,966	873	476							
Wadena County	3,648	1,058	511							
Waseca County	2,328	466	372							
Washington County	14,691	441	441	1						

Appendix C: Comparison of Estimated Number of Non-compliant SSTS by County to Projects Funded										
Jurisdiction	Total # SSTS	Calculated # of Failing	Calculated # of ITPH	CWF SSTS Projects in FY 2010	CWF SSTS Projects in FY 2011					
Watonwan County	1,292	323	388							
Wilkin County	1,060	594	32							
Winona County	4,735	1,515	568							
Wright County	15,101	4,530	302							
Yellow Medicine	1,737	434	434							
TOTALS	465,290	107,995	35,197	136	172					

Appendix D: Compa	ojects Funded			
County	All Feedlots Required	Estimated Non-	# of CWF	# of CWF
	to be Registered by	Compliant Feedlots	Feedlot	Feedlot
	County	under 300AU**	Projects in FY	Projects in FY
			2010	2011
Aitkin	Data not available*	Data not available*	1	
Anoka	Data not available*	Data not available*		2
Benton	Data not available*	Data not available*	3	_
Big Stone	64			
Blue Earth	292			
Brown	371			2
Carver	265			
Clay	114			
Cottonwood	274			
Dakota	203			
Dodge	257		5	
Douglas	410		1	
Faribault	410			
Fillmore	862	203	3	7
Freeborn	331		5	/
Goodhue	679			1
Houston	446		1	1
Jackson	328		1	1
	415			
Kandiyohi	415			
Lac Qui Parle				
Lake of the Woods	29			
Le Sueur	190			
Lincoln	416			1
Lyon	278			1
Marshall	67	16		
Martin	376			
McLeod	354			
Meeker	296			
Morrison	566		5	
Mower	354			
Murray	449			
Nicollet	307			
Nobles	403			1
Norman	43			
Olmsted	Data not available*	Data not available*		3
Pennington	53		ļ	
Pipestone	492		ļ	
Polk	81			
Pope	329			1
Red Lake	43			
Renville	281		2	
Rice	338			
Rock	472			
Scott	168			
Sibley	327			
Stearns	1,502	364	3	

Appendix D: Comparis	son of Estimated 2011 Non-cor	mpliant Feedlots to Pro	ojects Funded	
County	All Feedlots Required to be Registered by County	Estimated Non- Compliant Feedlots under 300AU**	# of CWF Feedlot Projects in FY 2010	# of CWF Feedlot Projects in FY 2011
Steele	271	58		
Stevens	135	22		
Swift	138	28		
Todd	723	183		
Traverse	40	8		
Wabasha	507	129		2
Wadena	129	31		
Waseca	212	43	1	
Washington	Data not available*	Data not available*	2	
Watonwan	163	29		
Winona	589	143	9	16
Wright	292	72		2
Yellow Medicine	288	63		
Grand Totals:	17,591	3882	36	39

*Counties that do not participate in the MPCA delegated County feedlot program **Data based on 2011 registration data from MPCA database. Assumes 27% of feedlots under 300 AUs non-compliant