

### **State Specific RIM/MN CREP Training**

9:00	Introduction, Welcome, and Progress – Sharon Doucette
9:15	MN CREP Signup Process Flow
9:25	General Program Guidance/Buffer Law
9:40	RIM Payment Rates
9:50	MN CREP Excel Application Workbook Version 06
10:00	RIM Program Eligibility/RIM/CREP Minimum Size Waiver Worksheet
10:15	Conservation Easement Financial Worksheet (CEFW)
10:30	Landowners Questionnaire and Assessment
10:40	Scoring & Scoresheets
11:30	Easement Application Module
11:45	Outreach
12:00	Next Steps & Adjourn





THANK YOU!!!

• MN CREP Signup starts June 3<sup>rd</sup> and goes until August 23<sup>rd</sup>, 2019

- Three Batching Periods are planned
  - June 28<sup>th</sup> primarily for CP23/CP23a's and Re-enrolled CRP
  - July 26<sup>th</sup> All CP's
  - August 30<sup>th</sup> All CP's

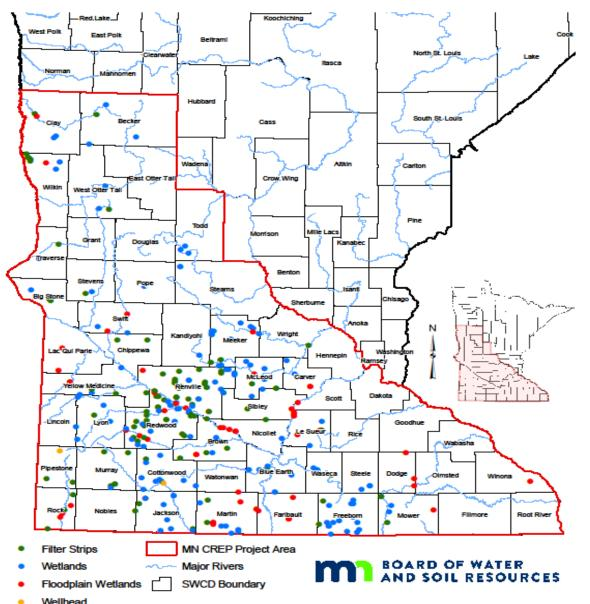




- Fifteen Batching Periods were conducted from May 15<sup>th</sup>, 2017 to September 30, 2018
- Applications were received and approved for funding:
  - On all four practices CP2, CP21, CP23 and CP23a
  - Nearly <u>300</u> applications funded on approximately <u>12,000 acres</u> (including both CRP-1 and RIM-Only acres)
  - 45 SWCDs have submitted applications

## Applications Funded Thru 8/20/18

### Minnesota Conservation Reserve Enhancement Program (MN CREP) Conservation Easements Applications Funded Through August 20th 2018





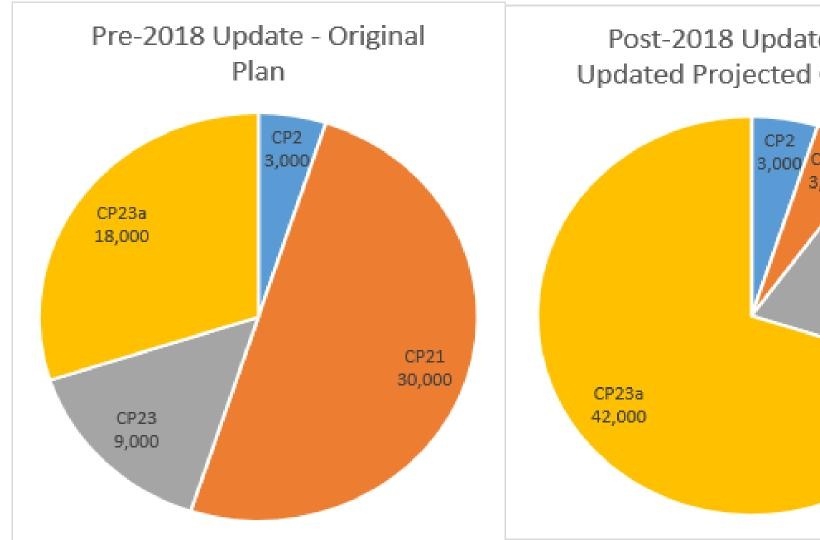
# MN CREP Update – Applications Funded as of 8/20/18

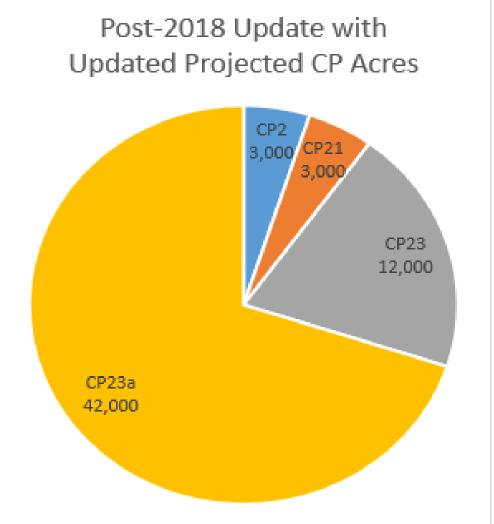


СР	Applications Received	Applications Funded	Acres Funded	Average Acres Per Application
CP-2	2	2	51	25.5
CP-21	119	100	822	8.2
CP-23	58	54	1,989	36.7
CP-23a	169	134	9,324	69.6
Total	348	290	12,186	42.0













Status	Numbers as of May 28,2019
RIM Easement Recorded	149
Application Funded Not Recorded	114
Application Pending with FSA – Interim Plans	16
Total Recorded and Not Recorded Funded Applications	279

- Average easement recording time after RIM Agreement is executed is approximately 7 months
- 290 applications initially funded down to 279 due to canceled or withdrawn applications and some of the 16 may be withdrawn





#### CP23/Cp23a Enrollment/Project Status –

#### 187 easements enrolled

- 43 Crop Cessation Easements (Farmed, Natural Wetlands) Mainly CP23's
- 144 Easements with Engineering/Construction (134 Construction Projects)





### CP23/CP23a Enrollment/Project Status –

- Engineering/Construction Projects—134
  - 132 Site Investigations/Surveys Completed
  - 60 Designed with Construction Plans Provided to SWCDs
  - 6 Projects Constructed
- Significant engineering/construction workload
- Additional Engineering Staff are being hired
- Concerns with weather and contractor availability







- Three Batching Periods are planned
  - June 28<sup>th</sup> primarily for CP23/CP23a's and Re-enrolled CRP
  - July 26<sup>th</sup> All CP's
  - August 30<sup>th</sup> All CP's



- MN State FSA Office Amendment 9 to Handbook 2-CRP approved by Washington and dated 11-27-18 - Get a copy from your local FSA Office
- Includes updated MN CREP III Signup Process Flow
- Changes made to assist with the 6 month CRP application period
- CRP-1 must be signed by FSA within 6 months of the landowner signature
- CRP contract start date can defer up to 6 months after contract signed by FSA



- MN CREP III Signup Process Flow A few steps to note
  - Step 1 "It is encouraged that local FSA/NRCS/SWCD staff work together to create an initial boundary, utilizing the CLU layer, the landowners deed and other physical situations."
  - Step 4 Producer submits MN CREP III PII release
  - Step 6 and 7 Documentation of Eligibility and Suitability Worksheet





- Boundary discussion
  - Coordinate early with all locally this is a critical step that if not done early can slow down the application processing –
    - Examples where offered area is -
      - Clearly in road right-a-way
      - Includes structures, rock piles, etc.
      - Not following the land-use boundary
  - CLU changes not required FSA guidance
  - See BWSR website MN CREP for SWCDs for supporting information



- MN CREP III Signup Process Flow A few steps to note
  - Step 12 Producer signs and dates completed CRP2-C and CRP-1
    - NOTE the 6 month application period begins.
  - Step 16 SWCD submits MN CREP Workbook and all required maps, forms, etc.
  - Step 18 BWSR recommends applications to fund to FSA in Washington
  - Step 19 BWSR confirms applications selected for RIM funding after 15 day period or sooner.



- MN CREP III Signup Process Flow A few steps to note
  - Step 24 NRCS provides FSA with NRCS-CPA-52 (Environmental Evaluation form) and signed conservation plan
  - Step 25 FSA completes their portion of NRCS-CPA-52 after all consultations completed.

NOTE –it can take 30 to 60 days to complete the cultural resources process with the State of Minnesota and Tribes



- MN CREP III Signup Process Flow A few steps to note
  - Step 28 County Office or County Executive Director of FSA locally approves and signs the CRP-1
  - Step 31 County FSA Office will provide copy of approved CRP-1 (NOTE this
    approved version must be uploaded to the MN CREP Application Module)





- A RIM easement must be recorded on the area covered by the approved CRP-1.
- Landowner must be made aware that there are easement acquisition steps after the CRP-1 is approved, that can take 6 to 12 months.
- Selling the property or making major changes during the period before easement recoding could jeopardize both the CRP contract and the RIM easement.





- <u>6 month application period</u> from time producer signs the CRP2C and the CRP-1 (Step 12) to local FSA signs CRP-1 (Step 28)
- 18 months from CRP-1 Contract approved by FSA for BWSR to record the RIM easement
- <u>36 month</u> to complete installation of conservation practices from the start date of the CRP contract







- Three Batching Periods are planned
  - June 28<sup>th</sup> primarily for CP23/CP23a's and Re-enrolled CRP
  - July 26<sup>th</sup> All CP's
  - August 30<sup>th</sup> All CP's





- Utilize the MN CREP RIM General Program Guidance Document,
   3/1/19 for guidance and direction
  - On BWSR website under Easements > MNCREP for SWCDs > Signup Documents and Supporting Information
  - Pay special attention to the Enrollment of Additional Easement Lands Outside of CREP Offer section



## Enrollment of Additional Easement Lands Outside of CREP Offer

- 1. Existing CRP Land no more than 50% of MN CREP Cropland acres
- 2. Other Lands no more than 20% of MN CREP Cropland acres
- 3. Additional Lands for CP23a Wetlands
  - a) MN CREP offer must be at 4:1 upland to wetland ratio then may enroll RIMonly Cropland up to a 8:1 total upland to wetland ratio
  - b) Existing CRP acres DO NOT qualify under this item
- 4. Buffer Law with Crop History Lands NEW see future slides



Enrollment of Additional Easement Lands Outside of CREP Offer

- Minimize RIM-Only Acres, since the state pays 100% of the costs for the easement and restoration on these acres
- RIM-Only acres, "... may be enrolled if they significantly improve the application's benefits..." See the Guidance Document introduction to this section





#### Enrollment of Additional Easement Lands Outside of CREP Offer

- Example to show maximums on a CP23a Non-floodplain Wetland—
  - MN CREP Cropland 100 acres (max 4:1 = 80 ac. upland and 20 ac. of wetland)
  - RIM Only Crop
    - <u>Item 1.</u> Existing CRP (50% of MN CREP Cropland) 50 acres
    - Item 2. Other lands (20% of MN CREP Cropland) 20 acres
    - <u>Item 3.</u> Additional upland up to 8:1, since MN CREP Cropland was at maximum allowable of 4:1 80 acres

This is not encouraged but shows maximums.



6 - B - Eligibility -Current CP23A Upland to Wetland Ratio

#### <u>Legend</u>



Upland Area



Wetland Basins

Upland Area: 100 Acres

Wetland Basins: 25 Acres

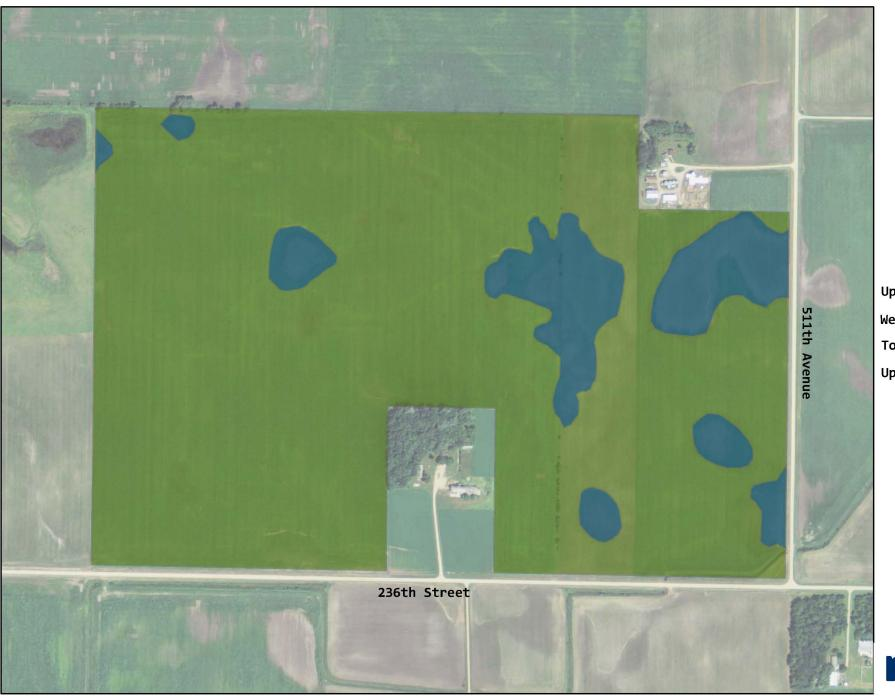
Total RIM Easement: 125

Upland to Wetland Ratio: 1 : 4



200 400 800 Feet





6 - B - Eligibility - CP23A Upland to Wetland Ratio Change

#### <u>Legend</u>



Upland Area



Wetland Basins

Upland Area: 185 Acres

Wetland Basins: 25 Acres

Total RIM Easement: 210 Acres

Upland to Wetland Ratio: 1 : 7.4



200 400 800 Feet





Enrollment of Additional Easement Lands Outside of CREP Offer

In limited situations waivers may be approved -

- Request waiver to Private Lands Program Manager (Tabor) then he will work with Easement Section Manager (Sharon) to make a decision.
- Don't submit application until waiver has been granted or denied (then offer must be redone)



### **General Ownership and Program Eligibility Questions**

Contact: Grant Bullemer at <a href="mailto:grant.bullemer@state.mn.us">grant.bullemer@state.mn.us</a>

or 651-539-2562

OR

or 651-539-2571





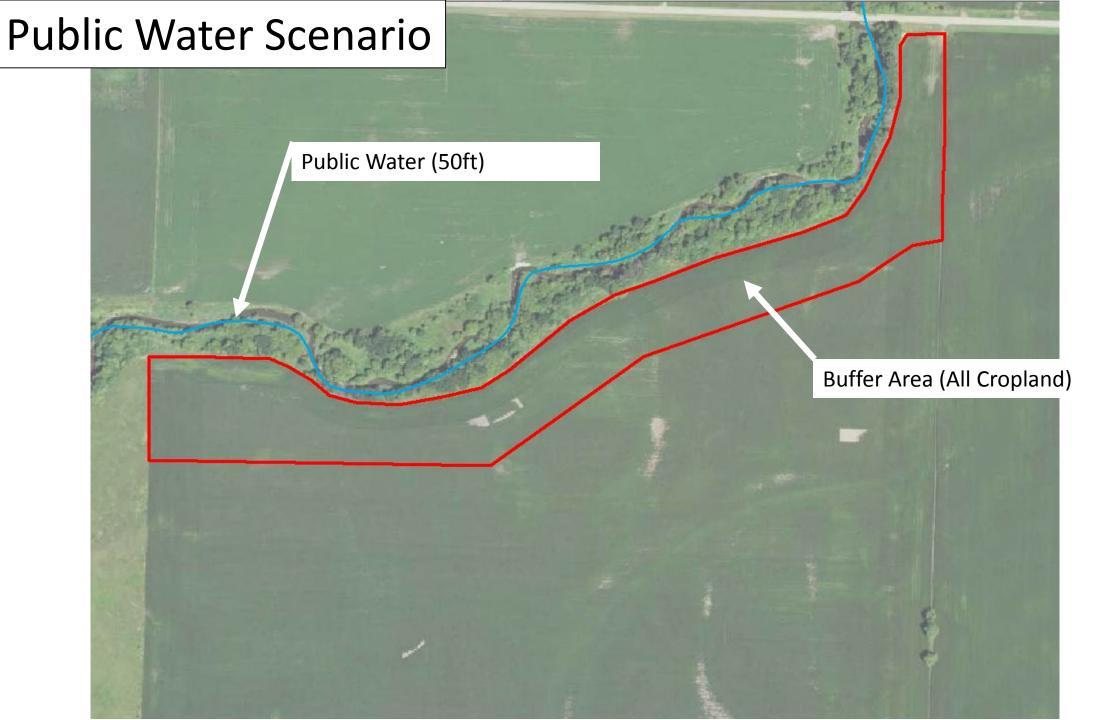
Enrollment of Additional Easement Lands Outside of CREP Offer Item 4. Buffer Law with Crop History Lands

- The first 50 feet adjacent to a Public Water governed by the Buffer Law:
  - Is generally not eligible for a CRP payment as a part of MN CREP
  - CRP payment is eligible for re-enrolled CRP land since the Buffer Law does not apply to existing CRP lands, including re-enrolled land
  - RIM-Only Non-Crop payment is possible for non-reenrolled CRP lands (CRP not expiring in the current year as well as non-CRP lands) if land meets 2 of 5 RIM Cropping History for the first 50 feet and the Sediment and Soluble Table in the NRCS 393 standard is followed.

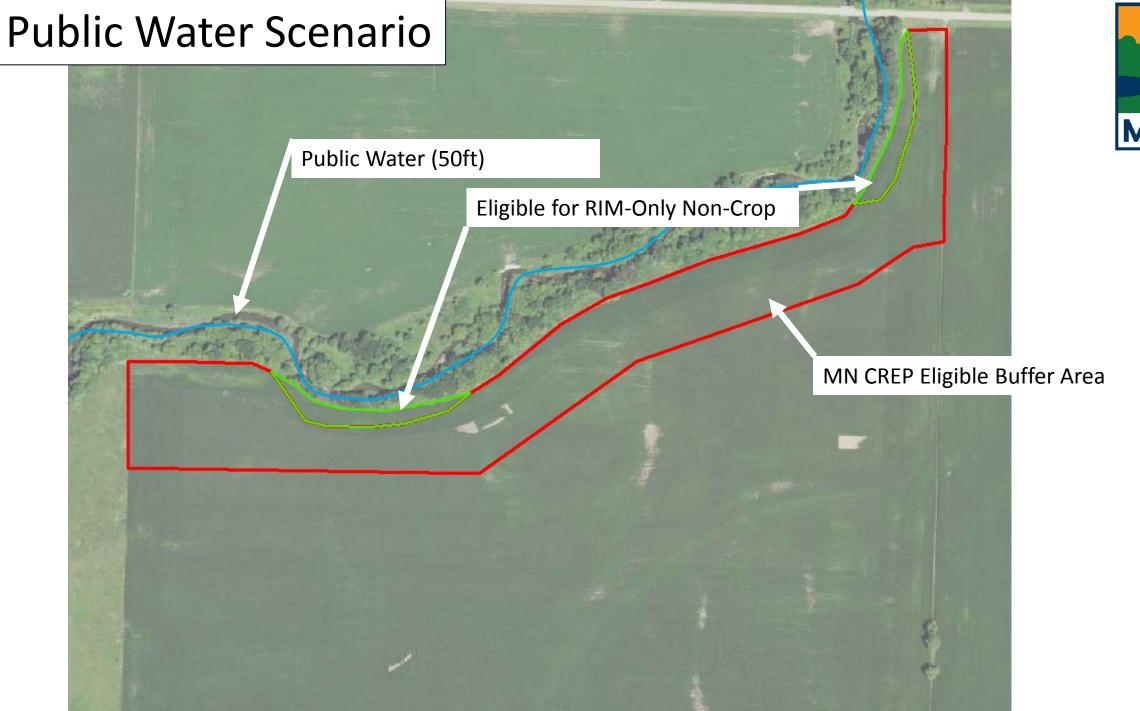


Enrollment of Additional Easement Lands Outside of CREP Offer Item 4. Buffer Law with Crop History Lands

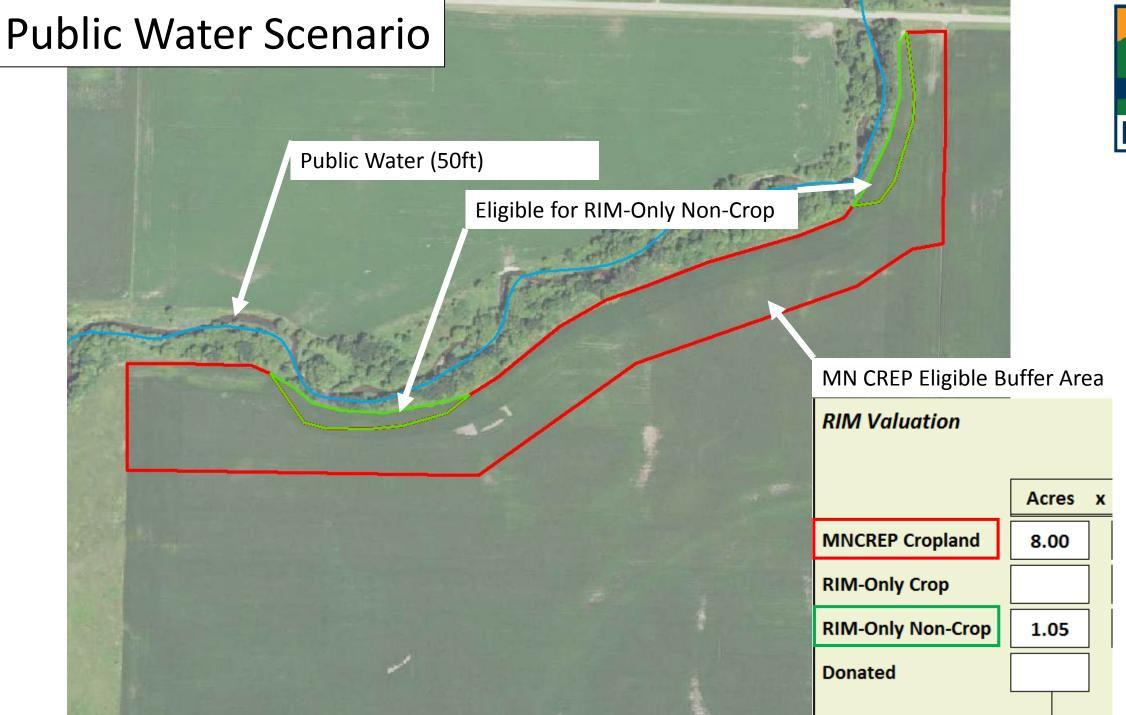
- FSA Minnesota Notice CRP-416 after November 1, 2018
  - Land immediately adjacent to land subject to the "Buffer Law" may be eligible If the resource concern is not being met with either the 50 foot or 16.5 foot width.
  - The first 50 or 16.5 feet would need to be in the CRP plan but would not receive CRP payments if that land is subject to the "Buffer Law"



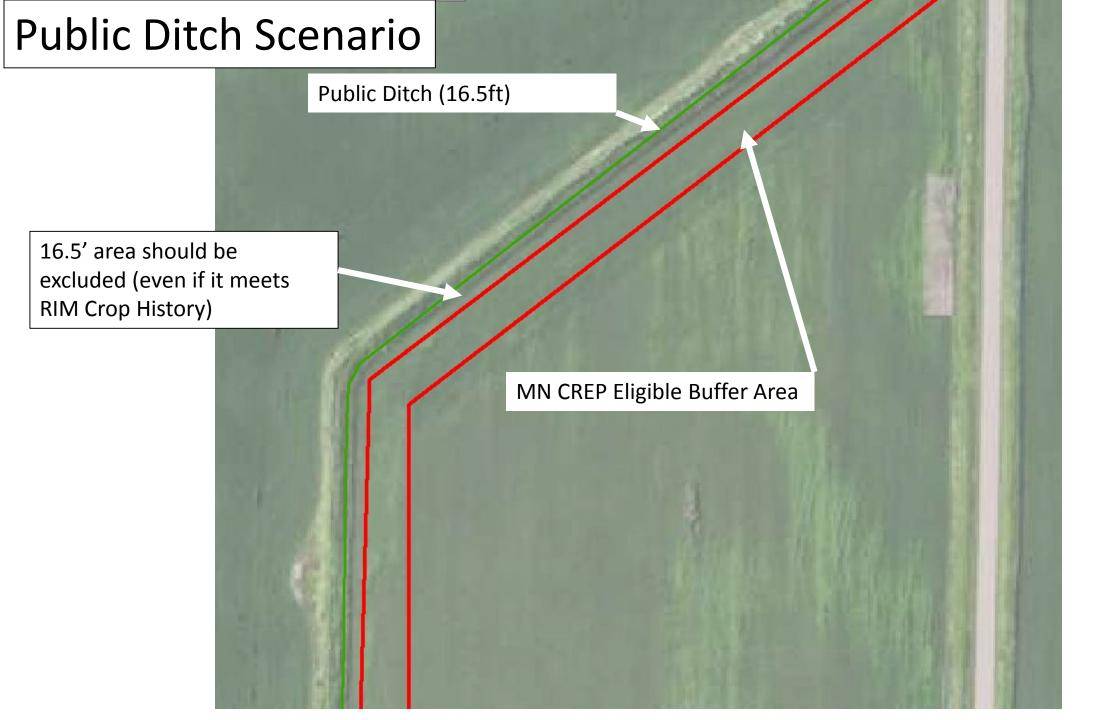




















- Three Batching Periods are planned
  - June 28<sup>th</sup> primarily for CP23/CP23a's and Re-enrolled CRP
  - July 26<sup>th</sup> All CP's
  - August 30<sup>th</sup> All CP's





- RIM Payment Rates
  - Last published by BWSR in 2018
  - Continue to be based on U of M collected data from county tax assessors by
    - County
    - Township
    - Land-use





- RIM Payment Rates
  - Formulated to approximate a percentage of the fee title value
    - 90% for cropland
    - 60% for non-cropland
  - U of M data shows
    - farm land prices have been increasing slightly for a few years, generally between 5 to 10% more
    - The future trend is constant or a slight increase





- 2018 MN CREP Landowner Payment Rates
- Sent via email on June 28<sup>th</sup>, 2018
- Use these rates for the 2019 sign-ups

<b>201</b> County	8 MN CREP Landowner Payment Rates  June 2018  MN Land Economics website data released Jan 2018  Metro counties located at end of this document  Township/City	3 3 MN CREP oland Rate	NEW)  A  18 RIM-only EP Crop Rate	5 018 RIM-only P Noncrop Rate
Clay	Glyndon city	\$ 4,244.85	\$ 3,784.17	\$ 2,193.72
Clay	Glyndon twp	\$ 4,913.35	\$ 4,380.12	\$ 2,539.20
Clay	Goose Prairie twp	\$ 4,161.02	\$ 3,709.44	\$ 2,150.40

2017 RIM Crop Rate (90%) WAS: **RIM Payment Calculation** Present Value Amount (2.3%) "Here's your total payment amount"

2018 MN CREP Cropland Rate

# IS NOW:

+14% +15% 90%



Present Value (+14%)

RIM Incentive (+15%)

"Here's total payment amount"



## Rates and Payment Calculations

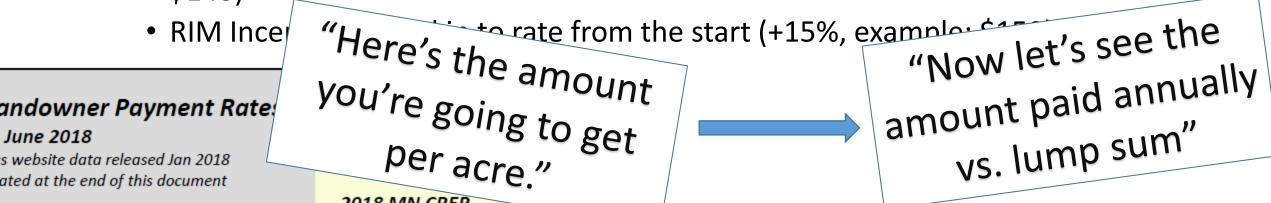


- Example: \$1000/acre (RIM 90% value) before is now \$1,290/acre with the adjustment.
- The MNCREP Cropland Rate includes:

**2018 MN CREP** 

**Cropland Rate** 

- 90% of AATV (example: \$1000)
- Present Value estimation folded in to rate from the start (+14%, example: \$140)



Township/City

Riceland twp 7,115.77



## IS NOW:



RIM Incentive (+15%)





### What's this rate used for?

- 1. Enrolling existing CRP (non-reenrolls)
- 2. Expanding from 4:1 up to 8:1 on CP-23a's





- Payment Calculations calculated on the Conservation Easement Financial Worksheet (CEFW)
  - MN CREP Cropland Rate Total CRP Payment = RIM MN CREP Cropland Payment
  - If Total CRP Payment greater than MN CREP Cropland Rate than participant gets CRP payment but no additional RIM MN CREP Cropland payment for the easement, this will be a rare situation, but –
    - To get the higher CRP payment they must have a RIM easement even if RIM does not contribute funds to the landowner
    - BWSR will still have significant costs tied to restoration, easement processing, easement stewardship and technical assistance at the state and local levels







- Three Batching Periods are planned
  - June 28<sup>th</sup> primarily for CP23/CP23a's and Re-enrolled CRP
  - July 26<sup>th</sup> All CP's
  - August 30<sup>th</sup> All CP's





#### Updated workbook – Version 06

- Need to collect some new data, address CRP changes and control data entry
- Must use this version for all new apps

- Majority of workbook is the same as before, except
  - Program Eligibility Form Buffer Law question deleted
  - CRP Data data validation for contract period dates, payment calculations
  - Conservation Easement Financial Worksheet (CEFW) existing CRP field, soil productivity incentive payment calculation, error messaging

## RIM MN-CREP Workbook Application Checklist



	Application	n Che	cl	dist				MNCF
	Landowner Name:	County/S	sw	CD Office:				
EQU	IRED FORMS AND DOCUMENTS FOR ALL APPLI	CATIO	NS	<b>3</b>				
	Conservation Easement Application Form		C	Conservation	n Easemo	ent Financ	ial Work	sheet (CEFW
	Program Eligibility Form		S	core Sheets	CP-2	CP-21	CP-23	CP-23a
	CRP Data			Questionna	ire & Eas	ement Ar	ea Asses:	sment Form
	(Note: All forms listed above o	an be fou	nd	in this workb	ook)			
AIR I	PHOTO AND/OR MAP DOCUMENTATION							
	ALL APPLICATIONS—Aerial photo displaying each of the Map 1	ne follow	vin	g (suggeste	d map g	roupings	provided	)
Г	Proposed preliminary easement boundary and photo s RIM-Only Crop (Existing CRP, Ineligible CRP), RIM-Only		-		el and li	st acres fo	or MNCRE	P Cropland,
	☐ Planned dimensions and distances for easement area. Identify section corners or centers.							
Г	Location and boundary of other conservation easemen applicable	ts contai	ine	ed within the	propos	ed applica	tion area	, if
Г	Location and name or number of any public waters or proposed application area, if applicable	oublic wa	ate	er wetlands t	that are	within or a	adjacent t	o the
Г	Location of building sites or utilities (pipelines, power li or adjacent to the planned easement area. Provide det				ons lines	or cables)	located v	within
	Map 2							
	Areas with crop history vs. no crop history; areas under	existing	g C	RP contract				
	APPLICATIONS WITH CP-23 AND/OR CP-23a—addition Map 3	nal docui	m	entation:				
	Documentation identifying any drainage components (	tile, ditch	he	s, pumps, et	c.)			
Г	Types and locations of basic wetland restoration strate tile reroutes, pump removal, ditch plugs, embankment	_			ed such a	s tile bloc	ks, tile ou	tlets,
Г	Location of all program eligible drained/altered wetlan wetlands that are unsuitable for scoring, identify them (ponded) areas exist within wetland areas and are used	separate	ely	from score	d wetlan	d areas. If		

Map 4

☐ LiDAR elevation information for application area and surrounding area





#### **STATE OF MINNESOTA CONSERVATION EASEMENT**





Application Forn	n
------------------	---

Landowner First Name	Landowner Last Nam	ne/Business*	Spouse's Name (if married)	Count	y/Field (	Office*
Complete Mailing Address (	Street, RFD, Box No.)*	Attention	City*	I	State*	Zip Code*
Phone Number (Home)	Phone Number (Work)	Phone Number (Cell)	E-Mail Address			
Project Name (if applicable)			Township 1 Name*	Sect*	TWP*	Range*
LSOHC Planning Unit			Township 2 Name: (if applicab	ole) Sect	TWP	Range
Easemen	t Type*		Total Ease	ment Acres†		
				asement ment†		

#### RIM MN-CREP Workbook Program Eligibility Form



	Program Enginity Form MNCR
	Landowner Name: County/SWCD Office:
•	Is landowner (MS 103F.511 Subd.6) required to be <u>certified by the MN Department of Agriculture</u>
	(MDA) before engaging in farming or having an interest in agricultural land?
	□ Yes □ No
	If yes, has the landowner obtained certification and has the SWCD verified certification using the MDA Corporate Farm Lookup website?
	□ Yes □ No
	Has the land been owned by the landowner, or a parent or other blood relative of the landowner, for at least one year before the date of application? (MS 103F.515, Subd. 2, (c), (1))
	□ Yes □ No
	Check the box below that best describes the current property ownership:
	☐ Individual ☐ Multiple Owners ☐ Husband and Wife ☐ Contract for Deed ☐ Trust ☐ Entity such as LLP or LL
	Has all land included in the CRP offer been in agricultural crop production for at least two of the past five years before the date of application, or does it meet one of the other requirements as listed in MN Rules section 8400.3030?
	□ Yes □ No
•	Is the offer greater than or equal to 8 acres in size?
	□ Yes □ No
	Click on "Minimum Size Waiver" button below to review criteria and fill out the waiver, if applicable.





### **Landowner Eligibility Types**

MN CREP

RIM Handbook

RIM's definition of an eligible "Landowner" means an individual or entity that is not prohibited from owning agricultural land under section 500.24 and either owns eligible land or is purchasing eligible land under a contract for deed.

MN Statute Section 500.24 was passed in 1971 to "encourage and protect the family farm as a basic economic unit, to insure it as the most socially desirable mode of agricultural production, and to enhance and promote the stability and well-being of rural society in Minnesota and the nuclear family." As such, section 500.24 requires certain entities be certified by the Minnesota Department of Agriculture before engaging in farming or having an interest in agricultural land.

In order to meet Landowner eligibility requirements, the following entities will need to either be certified or determined exempt by the Department of Agriculture:

- -Trust, Pension, or Investment Fund
- -Corporation
- -Limited Liability Company (LLC)
- -Limited Partnership (LP)
- -Limited Liability Limited Partnership (LLLP)

Note that General Partnerships and Limited Liability Partnerships do not need to submit an application. Also, Trusts that had owned land prior to May 16, 2000 are grandfathered in and do not need to submit an application.

## RIM Program Eligibility

1. Is landowner (MS 103F.511 Subd.6) required to be certified by the MN Department of Agriculture (MDA) before engaging in farming or having an interest in agricultural land?

∀es ✓ No

1. Is landowner (MS 103F.511 Subd.6) required to be certified by the MN Department of Agriculture (MDA) before engaging in farming or having an interest in agricultural land?

▼ Yes □ No.

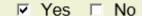
Has the landowner obtained certification and has the SWCD verified certification using the MDA Coorporate Farm Lookup website?

☐ Yes ☑ No Offer cannot proceed until certification is received. Ineligible for RIM MN-CREP if unable to obtain certification.

1. Is landowner (MS 103F.511 Subd.6) required to be certified by the MN Department of Agriculture (MDA) before engaging in farming or having an interest in agricultural land?

▼ Yes □ No.

Has the landowner obtained certification and has the SWCD verified certification using the MDA Coorporate Farm Lookup website?



#### MINNESOTA'S CORPORATE FARM REPORT



Home > Business Dev, Loans, Grants > Business & Marketing > Minnesota's Corporate Farm Report

Minnesota's Corporate Farm Report

Corporate Farm Application Instructions

**Explanation of Exemptions** 

Minnesota Statute Section 500.24 requires that all pension or investment funds, corporations, limited partnerships, limited liability companies, and irrevocable trusts must be certified by the Minnesota Department of Agriculture before engaging in farming or having an interest in agricultural land.

The law was passed in 1971 to "encourage and protect the family farm as a basic economic unit, to insure it as the most socially desirable mode of agricultural production, and to enhance and promote the stability and well-being of rural society in Minnesota and the nuclear family."

The corporate farm law restricts business entities (Corporations, Limited Partnerships, Trusts, etc) from engaging in farming or having any type of interest in agricultural land unless they satisfy certain requirements.

Entities must complete a corporate farm application and send it to the Minnesota Department of Agriculture (see application for mailing address). If the entity satisfies the requirements of the statute, the Department will send a certificate signed by the Commissioner stating that the entity is in compliance with the law.

Each year in February the Department will send out a renewal form to all certified entities to make sure the information on file at the Department is current. That report is due back to the Department by April 15th annually.

There is a \$15 fee requirement with any of the filings.

#### **FORMS + RESOURCES**

- Corporate Farm Application | Corporation (PDF)
- > Corporate Farm Application | Limited Liability Company (PDF)
- > Corporate Farm Application | Limited Partnership (or LLLP) (PDF)
- > Corporate Farm Application | Trust / Pension / Investment Fund (PDF)
- > Commissioner's Exemptions Report 2018 (PDF)
- > **O** Corporate Farm Lookup

625 ROBERT STREET NORTH, SAINT PAUL, MN 55155-2538 WWW.MDA.STATE.MN.US

Corporate Farm, Office: 651-201-6083



#### Minnesota's Corporate Farm Application

Minnesota Statute § 500.24 requires that all pension or investment funds, corporations, limited partnerships, limited liability companies, and trusts must be certified by the Minnesota Department of Agriculture before engaging in farming or having an interest in agricultural land.

#### **Corporation Application**

				Registration	#		(For Office Use)	
Name o	Name of Corporation:							
File # (l:	File # (Issued by the Secretary of State)							
Address								
City:					State:	Zip:		
Phone:			Email:					
My land is not considered highly erodible therefore a conservation plan is not needed.  Part or all of my land is considered highly erodible and I am implementing my conservation plan.  If you are unsure, consult with your county soil & water department. If you have highly erodible land, you will need to submit a conservation plan proposed by the Soil & Water Conservation District for Highly Erodible Land.								





### Corporate Farm Search

Company Name: %Name ×

(Optional) If you're not sure how a name begins, type a percent sign (%) in front of it.

If you're not sure how a name ends, only type the beginning of it. Do not include a percent sign.

County:

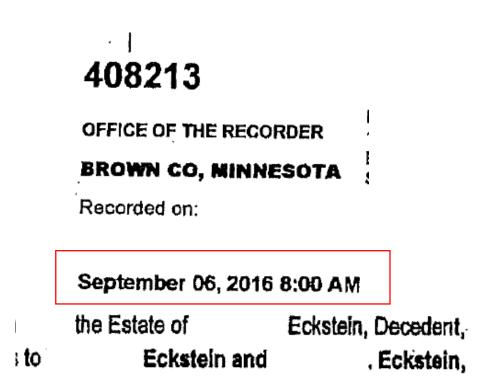


Search Reset

Download As Text



2.	Has the land been owned by the landowner, or a parent or other blood relative of the landowner, for at least one year before the date of application? (MS 103F.515, Subd. 2, (c), (1))							
	▼ Yes Γ N	No						
	Check the box	below that best de	scribes the current p	property ownership	:			
	✓ Individual	Multiple Owners	☐ Husband and Wife	Contract for Deed	☐ Trust	☐ Entity such as LLP or LLC		





• If current deed does not reflect ≥ 1 year of ownership from time of application, we need previous deed(s).



3. Has all land included in the CRP offer been in agricultural crop production for at least two of the past five years before the date of application, or does it meet one of the other requirements as listed in MN Rules section 8400.3030?

▼ Yes □ No

Acres enrolled as cropland in a qualifying federal or state conservation program (e.g., CRP) shall be considered as having cropping history for years enrolled.







- Eight acre minimum offer size
  - Chosen since the average CP21 size, per FSA was 8 acres
  - Administrative costs to record an easement is approximately the same whether it is a one or eight acre sized easement

 Goal is to maximize the amount of money paid to participants and minimize administrative costs





 In the MN CREP Agreement waivers to the minimum eight acre size were identified and agreed upon that would allow

"...offers less than eight acre to be scored and ranked in the same manner as offers of eight acres or more..."

• Offer = Application

04/05/2017 19:12:34

# RIM MN-CREP Workbook RIM/CREP Minimum Size Waiver Worksheet





andowner/Project Name:	County/SWCD Office:

This form documents whether a CRP offer under the Minnesota Water Quality and Habitat CREP has met the criteria necessary to waive the 8 acre minimum requirements per the State of Minnesota CREP eligibility requirements criteria. This allows the offer to be scored and ranked. This does not guarantee that the offer will be approved, only that it will be scored and ranked the same as all other eligible offers.

#### Socially Disadvantaged, Limited Resource, or Beginning Farmer or Rancher

At least one person or legal entity on the offer is a socially disadvantaged, limited resource, or beginning farmer or rancher as determined by CCC. The determination will be provided by FSA to the local SWCD.



- At least one person or legal entity on the offer meets the USDA definition of –
  - Socially disadvantaged
  - Limited resource
  - Beginning farmer or rancher



- Those who wish to self-certify as one of the previously listed categories must complete a CCC-860 form at the local FSA office
- The local FSA office will provide the CCC-860 to the SWCD office to be used in the processing of the RIM application
- A copy of the CCC-860 will be included with the Waiver Worksheet when the RIM application is submitted



- Other waiver conditions may apply:
  - Technical reasons
  - Maximize environmental benefits

For land offered as CP-2					
The majority (>50%) of the land offered as CP-2 is physically located within a Wellhead Protection Area (WHPA) identified by the Minnesota Department of Health (MDH) AND mapped as very high and/or high vulnerability. The WHPA must be located within the Minnesota Water Quality and Habitat CREP project area.					
For land offered as CP-21					
The CP-21 will be immediately adjacent to a Public Water included on the Buffer protection map.					
The CP-21 will be contiguous (immediately adjacent or directly across the watercourse) to already permanently protected land (fee title or easement).					
The CP-21 will be contiguous (immediately adjacent or directly across the watercourse) to another Minnesota Water Quality and Habitat CREP eligible offer or approved contract.					
The CP-21 will, at a minimum, require the width needed for filtering sediment, soluble materials and pathogens according to NRCS Documentation of Eligibility and Suitability for Filter Strip CP21 and the NRCS Filter Strip practice standard.					
For land offered as CP-23 or CP-23a					
The CP23 or CP23a will be immediately adjacent to already permanently protected land (fee title or easement) OR another Minnesota Water Quality and Habitat CREP eligible offer or approved contract.					
Landowner Signature Date SWCD Signature Date					
r SWCD office use only					
<b>Waiver Granted</b> —at least one box checked above <b>Waiver Denied</b> —no boxes above checked					





- The RIM/CREP Minimum Size Waiver Worksheet
  - Completed at the SWCD level
  - Signed by the Landowner
  - Signed by the SWCD along with a determination made and the appropriate box checked (Waiver Granted or Denied)
    - On form make sure decision is checked when submitting workbook
    - In addition, attach copy of form with signatures and decision box checked as an attachment to the submittal







- Three Batching Periods are planned
  - June 28<sup>th</sup> primarily for CP23/CP23a's and Re-enrolled CRP
  - July 26<sup>th</sup> All CP's
  - August 30<sup>th</sup> All CP's

## RIM MN-CREP Workbook CRP Data



Landowner Name:	County/SWCD Office:

\*Information entered on this worksheet MUST be taken directly from a CRP-1 Conservation Reserve Program

Contract that has been signed and dated by the participant in section 12.A (4)

#### CRP-1 CONSERVATION RESERVE PROGRAM CONTRACT

11 A Tract No.

4. ACRES FOR ENROLLMENT*	9. CONTRACT PERIOD (MM-DD-YYYY)*				
	FROM: 10-01-2019 TO: 09-30-203				

CRP-SIP
Ineligible: Total

10.A. RENTAL RATE PER ACRE	10.B. ANNUAL CONTRACT PAYMENT*	10.C. FIRST YEAR PAYMENT
	\$1.00	

11 B Field No. 11 C Practice No.\* 11 D Acres\*

II.A. Hdtt No.	II.b. Held No.	11.C. Plactice NO.	II.D. Acres

12.A (4) Participant's CRP-1 Signature Date (MM-DD-YYYY)\*

08-01-2019

#### CRP-SIP Ineligible: Partial

CID to all all la

Sir ineligible
SIP Ineligible

SIP Ineligible

## Version 6 Workbook



#### **Contract Period From:**

- First day of month
- 2019 or later

#### **Contract Period To:**

September 30<sup>th</sup>

#### Contract Length:

- Can't be <14 or >15 years
- If between 14 and 15, 1<sup>st</sup> year payment required

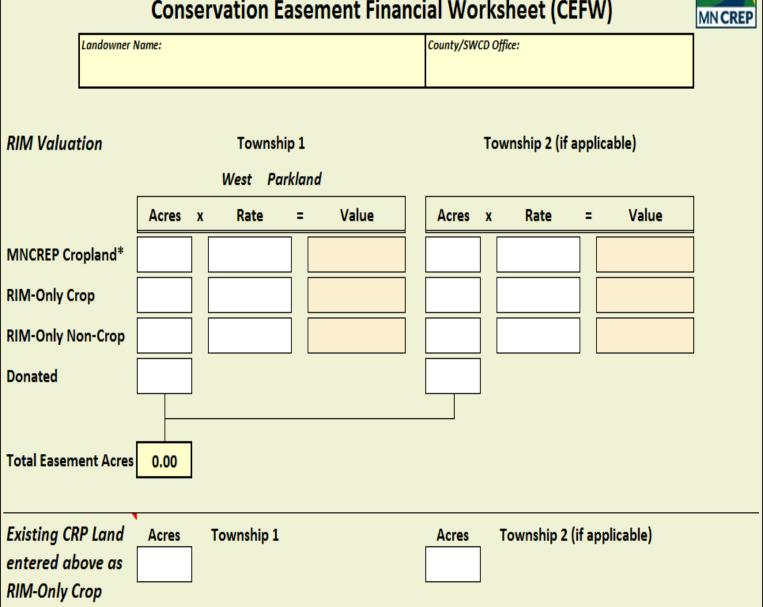
#### CRP Contract Payment Calc:

 Contract period dates used for payment calculation

#### RIM MN-CREP Workbook Conservation Easement Financial Worksheet (CEFW)

MN CREP	

	المسا
	-
	MN CREP
٦	









- Conservation Easement Financial Worksheet (CEFW)
  - Utilize the respective MN CREP RIM Township value in the appropriate rate column –
    - MNCREP Cropland
    - RIM-Only Crop (doesn't include CREP Incentive)
    - RIM-Only Non-Crop



## **Lands with Crop History:**

MNCREP Cropland: Easement acres eligible for this higher payment rate must meet both CRP and RIM eligibility and crop history requirements and be enrolled in MN CREP.

RIM-Only Crop: Easement acres eligible for this payment rate must meet RIM eligibility and crop history requirements, but do not currently meet CRP requirements for enrollment as MNCREP Cropland acres. Easement acres eligible for this payment rate are limited.

## **Lands without Crop History:**

RIM-ONLY NON-CROP: Easement acres eligible for this payment rate must meet RIM eligibility, but do not meet crop history requirements. Easement acres eligible for this lower payment rate are limited.





- Conservation Easement Financial Worksheet (CEFW)
  - RIM-Only Crop can include the following categories of land as identified in the Guidance Document not eligible for the CRP portion of MN CREP –
    - Existing CRP expiring in a future federal fiscal year
    - Expiring CRP not eligible for re-enrollment (4:1 to 8:1 or land use changes like trees)
    - Cropland tied to Item 2. Other Lands or 3. Additional Lands in the Guidance Document

#### **RIM Payment Calculation**


Service of the servic
MN CREP

Total RIM Payment	\$0.00	
Soil Productivity Incentive Payment	+	\$0.00
RIM-Only Non-Crop Payment	+	\$0.00
RIM-Only Crop Payment	+	\$0.00
MNCREP Cropland Payment		\$0.00

(MNCREP Cropland Value minus Total CRP Payment)

(generally applies if CRP acres enrolled have acceptionally

high soil rental rates)



- An additional incentive payment
- Basically, calculates what the landowner would have received if they signed up for two consecutive CCRP contracts
  - Application workbook back-calculates the SRR
  - Uses current CCRP process (90% of SRRs, no SIP)

\$0.00





- Conservation Easement Financial Worksheet (CEFW)
  - Red Flag Warnings Two Scenarios that will indicate the Guidance Document is not being followed
    - RIM-Only Crop >50% of MNCREP Cropland for existing CRP will show an error in the Existing CRP Land Entered Above
    - RIM-Only Non-Crop >20% of MNCREP Cropland
    - Waivers to these two scenarios are only expected in very limited cases

# MNCREP Application Workbook (Ver. 06)



	3		STATE OF MINNESOTA CONSERVATION EASEMENT	Sheet 1 of 2		
MN	CREP	Landowner Questionnaire and Easement Area Assessment Form    County/SWCD Office:   County/SWCD Office:				
		Please che	eck either Yes or No, and other appropriate boxes where requested. Provide answers to each quest	ion.		
1.	☐ Yes	□ No	Are there any known property deed encumbrances? If so, check all that apply and exp    Judgements			
			) Judgements   Liens   Mortgages   Assessments   East	ements		
				<u>.</u>		
2.	☐ Yes	□ No	Are you aware of any wells within the planned easement area? If yes, are they:	•		
			☐ Active ☐ Inactive - Sealed ☐ Inactive - Not Sealed			
3.	□ Ves	□ No	Are you aware of any severed mineral rights on the property? If yes, these rights own	ad by:		
٥.	, 163	, 110		Other		
4.	☐ Yes	□ No	Is part of the proposed easement area within a platted subdivision?	•		
5.	☐ Yes	□ No	Have you received a written notice of violation of any local, State, or Federal regulation			
			includes DNR Shoreland Rules part 6120.3300, MN Wetland Conservation Act, MN 103E Ditch Buffers, and MN 103F Buffer Law.			





If re-enrolling expiring CRP as MNCREP Cropland, mark YES for #8 on Landowner Questionnaire and Easement Area Assessment Form and provide comments (e.g., expiring CRP re-enroll)

## MNCREP Application Workbook (Ver. 06) Questionnaire



8.	▼ Yes  No	Is some or all of the property currently enrolled in another state or federal conservation program (e.g. CRP) or is it encumbered by another conservation easement (RIM, WRP, Wetland Banking/Mitigation, U.S. Fish and Wildlife, Land Trust, etc.)? If yes, explain:
		Expiring CRP re-enroll and 5 acres existing CRP expires 2022
		Note, lands in certain conservation programs or containing other conservation easements may be restricted or ineligible for enrollment. Refer to eligibility guidance for additional information.





If a CP23a where the MN CREP offer has maximized the 4:1 upland to wetland ratio and additional RIM-Only Cropland will be added up to a total of 8:1 upland to wetland ratio explain this situation through maps and a statement in #9 on the Landowner Questionnaire and Easement Area Assessment Form







- Three Batching Periods are planned
  - June 28<sup>th</sup> primarily for CP23/CP23a's and Re-enrolled CRP
  - July 26<sup>th</sup> All CP's
  - August 30<sup>th</sup> All CP's



### MN CREP

### **Environmental Benefits Scoring Sheet Instructions**

**CP2** Wellhead Protection

**Areas** 

**CP21** Grass Filter Strips

CP23 Wetland Restoration –

**100 YR Floodplain** 

CP23A Wetland Restoration – non 100 YR Floodplain







- Purpose of Scoring to assign an environmental score to an application that can be used for funding decisions
- Each CP for CREP has Target Acres
- Only like CP Practices will be Scored and Ranked together
- Multiple CP Offers: Scored by CP with the largest acreage
- Scoring Thresholds: TBD but will use 2018 thresholds as a starting point





- Each CP has its Own Scoring Sheet
- Click on Appropriate Box or Boxes within each Section
- Scores are Automatically Calculated
- Too Many Checks or Checks in Wrong Areas Results in an "Error" Message
- Refer to Scoresheet Instructions found on the BWSR website under MN CREP for SWCDs
- Offer = Application



## Scoring

Scoring Thresholds from the last Batching Period (8/20/18)
 can be used as a guide for new sign-ups—

Practice	Minimum Score
CP-2	60
CP-21	27
CP-23	12
CP-23a	40

## CP 2 & CP21 Environmental Benefits Scoring Sheet Instructions





### CP-2 Scoresheet



1. LOCATION - The majority (>50%) of the land offered as CP2 is physically located within a Wellhead Protection Area (WHPA) identified by the Minnesota Department of Health (MDH) and mapped as very high and/or high vulnerability. The WHPA must be located within the Minnesota Water Quality and Habitat CREP project area.

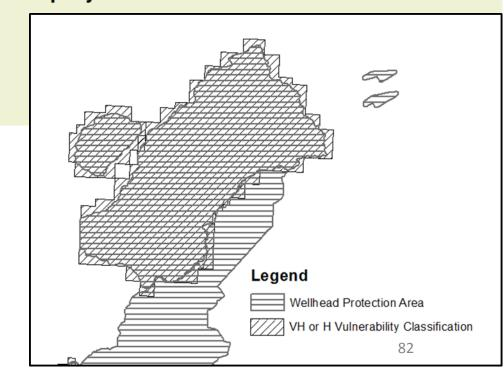
Score

0

(maximum score 50)

☐ a. Yes — 50 pts

□ b. No — 0 pts



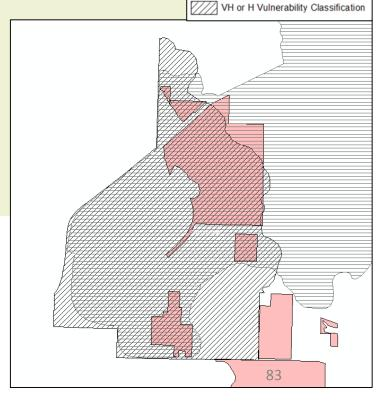
### CP-2 Scoresheet



2. SPATIAL RELATIONSHIP - The offer and other existing permanently protected land (fee title or easement) amounts to \_\_\_\_\_% protection of the very high and/or high vulnerability portions of the WHPA. Offer acres + Existing protected acres ÷ VH and/or H vulnerability acres within WHPA (maximum score 50)

- ☐ a. 75-100% 50 pts
- □ b. 50-74% 40 pts
- ☐ c. 25-49% 30 pts
- ☐ d. 10-24% 20 pts
- ☐ e. < 10% 10 pts

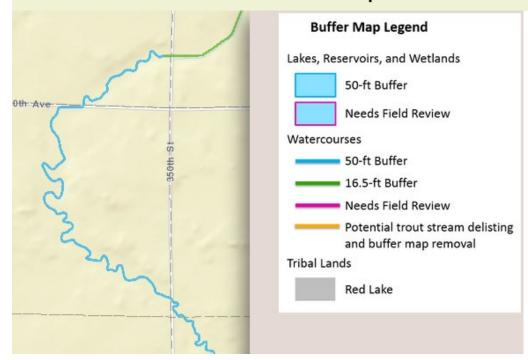








- 1. LOCATION At least a portion of the CP21 offer is adjacent to a: (maximum score 20) Score
  - ☐ a. Public water included on the Buffer protection map 20 pts
  - □ b. Public drainage system included on the Buffer protection map − 7 pts
  - c. Priority water identified in a State approved local water plan 7 pts
  - ☐ d. None of the above 0 pts



### CP-21 Scoresheet



#### 2. LINEAR CORRIDOR CONNECTIVITY (maximum score 15)

- □ a. Permanently protected land (fee title or easement) or another Minnesota Water
   Quality and Habitat CREP eligible offer or approved contract is on both ends of the land to be devoted to CP21 15 pts
- □ b. Permanently protected land (fee title or easement) or another Minnesota Water
   Quality and Habitat CREP eligible offer or approved contract is only on one end of the land to be devoted to CP21 7 pts
- c. Permanently protected land (fee title or easement) or another Minnesota Water Quality and Habitat CREP eligible offer or approved contract on the same watercourse/water body is within one mile of either end of the land to be devoted to CP21 — 4 pts
- d. Permanently protected land (fee title or easement) or another Minnesota Water Quality and Habitat CREP eligible offer or approved contract on the same watercourse/water body is greater than one mile from either end of the land to be devoted to CP21 — 2 pts

Score

0







3. LENGTH — total length of the CP21 offer in linear feet as measured as close to the watercourse as possible, each side is counted and added together (if both sides of a watercourse are a part of the offer) (maximum score 30)

Score

0

- $\Box$  a. > 20,000 ft 30 pts
- $\Box$  b. > 5,000 and ≤ 20,000 ft 20 pts
- $\Box$  c. > 2,500 and ≤ 5,000 ft 12 pts
- $\Box$  d. > 1,000 and ≤ 2,500 ft 8 pts
- ☐ e. ≤ 1,000 ft 4 pts



2,500 Feet

Sediment and Sediment Associated Materials Potential (derived from MN NRCS
Filter Strip Standard 393, Table 1). Select the score that represents the specific
filter strip situation of the CP21 offer as utilized when filter strip width was
determined. (maximum score 17)

RUSLE2 Soil Loss	Upland W	atershed Area	to Filter Strip	Area Ratio
tons/acre/yr	60:1	40:1	20:1	10:1
≤ 2	□ 5	□ 5	□ 5	□ 5
2.1-4	<b>1</b> 3	<u> </u>	<b>7</b>	<b>5</b>
4.1-6	N/A	<b>1</b> 3	□ 10	<b>7</b>
6.1-8	N/A	□ 17	<b>1</b> 7	<u> </u>

<u>OR</u>

Soluble Materials Potential (sediment and sediment associated materials potential already included in the chart below) (derived from MN NRCS Filter Strip Standard 393, Table 1). Select the score that represents the specific filter strip situation of the CP21 offer as utilized when filter strip width was determined. (maximum score 35)

% Slope of	Upland W	atershed Area	to Filter Strip	Area Ratio
Contributing Area	60:1	40:1	20:1	10:1
1.1-3	□ 22	<b>2</b> 0	□ 17	□ 14
3.1-5	<b>2</b> 9	☐ 25	22	<b>2</b> 0
5.1-12	□ 35	□ 30	□ 29	<u>24</u>



## CP2 Wellhead or CP21 Filter Strip



### Scoring and RIM-Only applicability

Contact: Tabor Hoek at

tabor.hoek@state.mn.us or

507-537-7260








- Three Batching Periods are planned
  - June 28<sup>th</sup> primarily for CP23/CP23a's and Re-enrolled CRP
  - July 26<sup>th</sup> All CP's
  - August 30<sup>th</sup> All CP's



### CP 23 and CP23A

### **Environmental Benefits Scoring Sheet Instructions**



### Section A. Restoration Benefits – Maximum Score 50 points

MN CREP

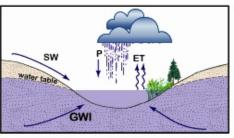
- Factors Affecting Section Scoring
  - Number and Size of Restorable Wetlands
  - Type of Wetlands Being Restored
  - Functional Gain from Identified Restorations
  - Extent of Upland Buffer Included

- Two Parts of the Section
  - Depressional Wetland Landscape Setting
  - Non-Depressional Wetland Landscape Setting (can only score in one area)

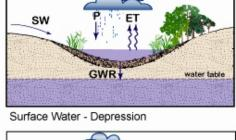
### **Definitions**

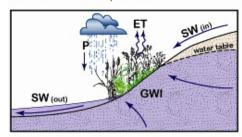


- Depressional Wetlands
- Non-Depressional Wetlands
- Farmed Only Wetlands
- Drained Wetlands
  - Effectively Drained
  - Partially Drained
- Basin
- Size of Largest Basin
- Total Upland to Wetland Ratio

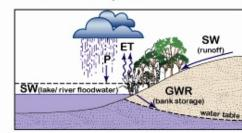


Ground Water - Depression

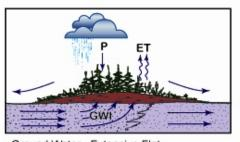




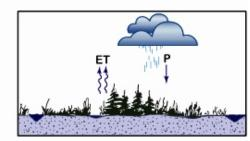
Ground Water - Slope



Surface Water - Slope



Ground Water - Extensive Flat

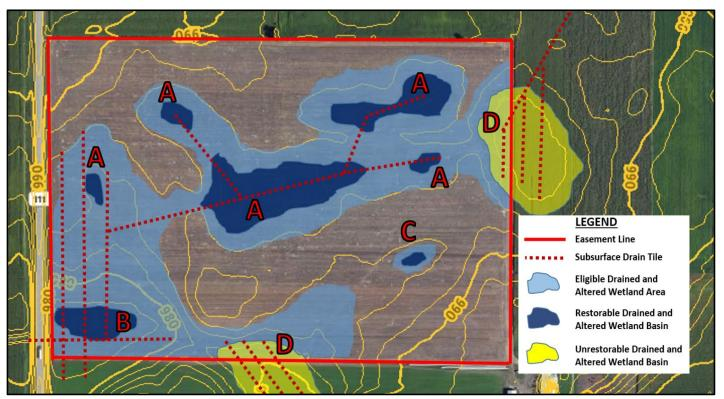


nsive Flat

P = Precipitation ET = Evapotranspiration SW = Surface Water

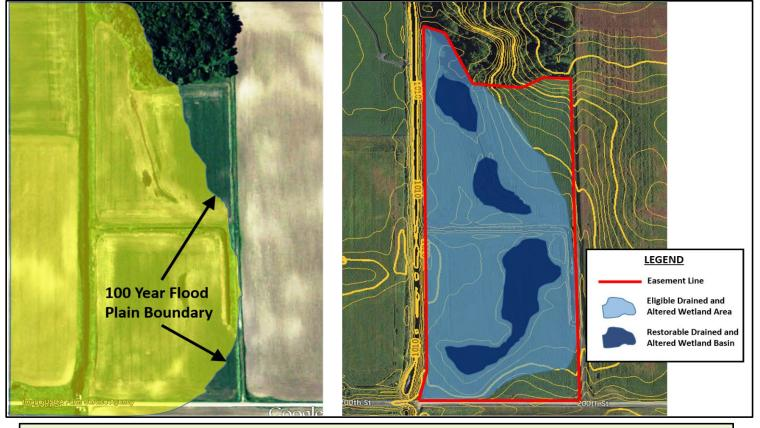
Surface Water - Extensive Flat

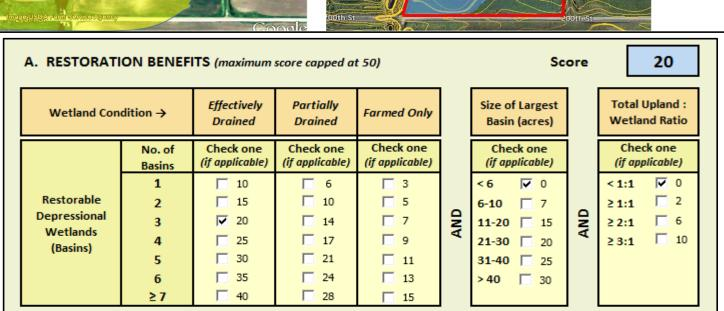
GWI = Ground Water Inflow GWR = Recharge to Ground Water



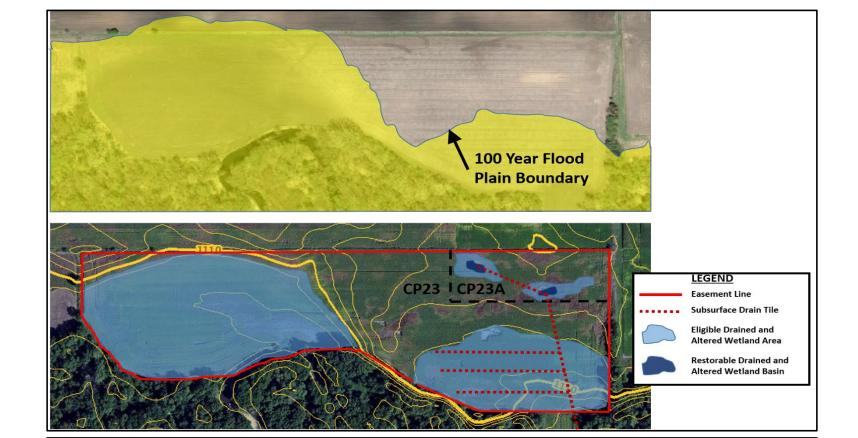
A. RESTORATION BENEFITS (maximum score capped at 50)					Sco	ore	47	
Wetland Condition →		Effectively Drained	Partially Drained	Farmed Only		Size of Largest Basin (acres)		Total Upland : Wetland Ratio
	No. of Basins	Check one (if applicable)	Check one (if applicable)	Check one (if applicable)		Check one (if applicable)		Check one (if applicable)
Restorable Depressional Wetlands (Basins)	1 2 3 4 5	10 15 20 25 30	6 10 14 17 21 24	7 5 7 9 11 13	AND	<6	AND	<1:1
	≥7	T 40	□ 28	<b>1</b> 5		,		











#### A. RESTORATION BENEFITS (maximum score capped at 50)

Score

13

Wetland Con	Wetland Condition →		Wetland Condition → I · · I		Partially Drained	Farmed Only
	Wetland Acres	Check one (if applicable)	Check one (if applicable)	Check one (if applicable)		
Restorable Non-	< 10	<u> </u>	□ 3	□ 1		
Depressional	10 - 40	<b>▼</b> 9	<u> </u>	<u> </u>		
Wetlands	41 - 80	☐ 12	□ 8	<b>▼</b> 4		
	81 - 120	☐ 16	☐ 11	□ 6		
	≥ 121	□ 20	☐ 14	□ 8		

	Total Upland : Wetland Ratio				
Check one (if applicable)					
< 1:1	✓	0	l		
≥ 1:1		2	l		
≥ 2:1		6	l		
≥ 3:1		10			

MN CREP

## Section B. Ecological / Habitat Benefits – Maximum Score 20 points

# MN CREP

Helps further define benefits of CP23 and CP23a

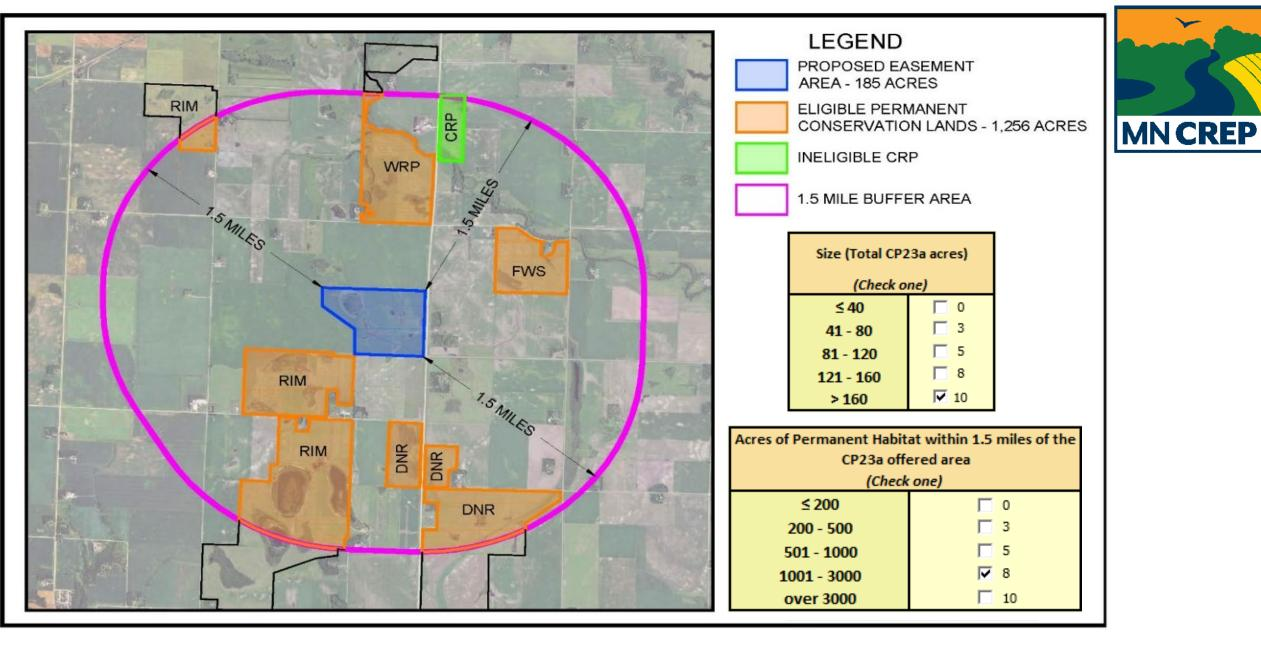
- Applications with larger acreage receive more points
- Proximity to permanently protected land within a 1.5 mile radius receive additional points
  - DNR WMA's, SNA's, Public Waters Wetlands
  - USFW WPA's, State & Federal Wildlife Refuges
  - TNC Preserves, state and national forests
  - Perpetual RIM, WRP and USFW conservation easements
  - Approved CRP offers as part of MN CREP
  - Does <u>not</u> include stand alone CRP, CCRP

## Section B. Ecological / Habitat Benefits – Maximum Score 20 points

Helps further define benefits of CP23 and CP23a

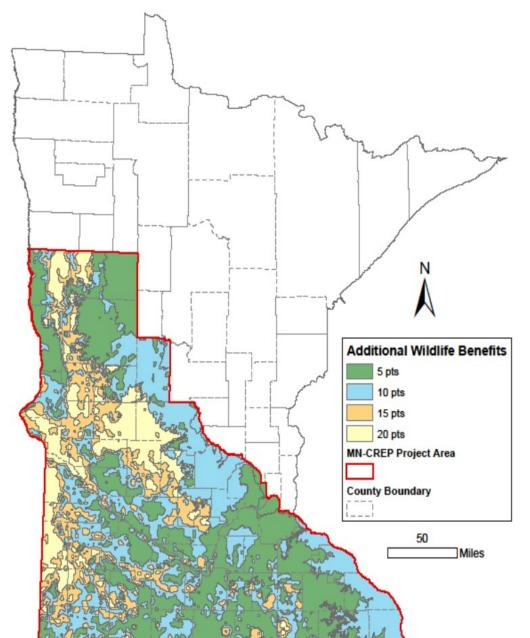
- BWSR website link to the MN CREP shapefiles for Section B. Ecological/Habitat Benefits —
  - https://bwsr.state.mn.us/mn-crep-swcds > SHAPEFILES







### Section C. Additional Wildlife Benefits – Maximum Score 20 points





### Landscape position using USFWS HAPET

If the easement boundary crosses a landscape position then score the majority of the offered area (greater than 50%)

### D. ADDITIONAL CONSIDERATIONS (maximum score 10)

Score

0

# MN CREP

### (Check all that Apply)

1.	The majority of the area within the CP23a offered area is within a Prairie Plan Core or Corridor Area.	□ 4
2.	The CP23a offered area is beneficial to, and within 1 mile of breeding/population of Federal or State listed Endangered or Threatened species as identified by DNR Natural Heritage Database (State Special Concern species shall not be considered). Federal species to be considered include Endangered, Threatened, and Candidate species, including designated critical habitat (e.g. Topeka shiner).	□ 2
3.	The CP23a offered area buffers and/or the majority of runoff from it drains to and is within 1/2 mile of a DNR Protected Waters or designated aquatic management areas.	□ 2
4.	The CP23a offered area project will result in addressing water quality concerns for conventional pollutants (examples: sediment, phosphorus, hydrology, bacteria, nitrogen) as identified in a TMDL report or implementation plan or a Watershed Restoration and Protection Strategy (WRAPS).	<b></b> 2
5.	The predominant soils (more than 50%) within the CP23a offered area are Highly Erodible Land (HEL) or Partially Highly Erodible Land (PHEL).	<b></b> 1
6.	The majority of the contributing watershed(s) to the CP23a offered area is in agricultural use.	□ 1

Note: If points are taken for considerations 1 thru 3, additional documentation must be provided. Refer to Site Evaluation Form - Instruction documents for further information.

### Section D. Additional Considerations – Maximum Score 10 points

Documentation must be provided for 1 thru 3 in this section

MN CREP

- Consideration 1 Aerial photo of application location w/respect to Prairie Plan Core or Corridor Area
- Consideration 2 Aerial photo of application location w/respect to a 1 mile radius of Federal or State listed Endangered or Threatened species.
- Consideration 3 (only applicable to CP-23a) Aerial photo w/respect to ½ mile radius of downstream DNR Protected Waters or designated aquatic management areas.

## **CP23 Wetland or CP23A Floodplain Wetland**



MN CREP Wetland Restoration Training – March 2019

- The sessions went into depth on wetland restoration/vegetation implementation for CP23/CP23a and other important topics
- PowerPoints were used during the training and these will be posted to the BWSR website under MN CREP – MN CREP for SWCDs – Training & Webinar Information link
- If there is a need for this training to be delivered again CREP-wide as a WebEx let Tom Wenzel know and it will be scheduled

## **CP23 Wetland or CP23A Floodplain Wetland**



RIM-Only applicability

Contact: John Voz at john.voz@state.mn.us or 218-846-8426

Wetland restorability and scoring

Contact: Tom Wenzel or Karen Bonde <a href="mailto:thomas.wenzel@state.mn.us">thomas.wenzel@state.mn.us</a> or 651-296-0883; <a href="mailto:karen.bonde@state.mn.us">karen.bonde@state.mn.us</a> or 651-297-3998



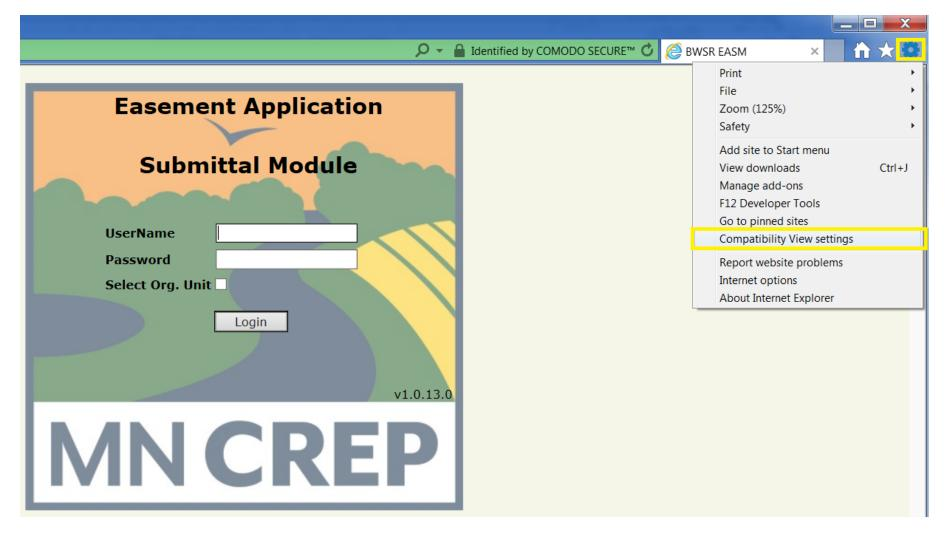




- Three Batching Periods are planned
  - June 28<sup>th</sup> primarily for CP23/CP23a's and Re-enrolled CRP
  - July 26<sup>th</sup> All CP's
  - August 30<sup>th</sup> All CP's

## Application Module: Access and Configuration



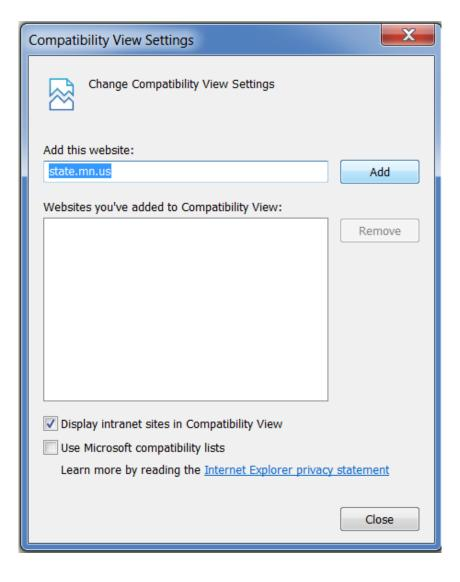












### Application Module



## Easement Application Module Information







#### **Application Submittal Guidance**

Refer to the MN CREP Easement Application Workbook's "Instructions – Menu" tab for guidance on importing application materials. Take special note of the allowed file types for each of the required application documents.

#### Application Materials & Program Guidance

The MN CREP Guidance Materials webpage contains the Application Workbook, Program Guidance, and any additional documents or links that will assist you with preparing applications. Make sure to refresh the webpage (press F5) to see the most up-to-date information.

The RIM Handbook goes into greater detail about RIM Program specifics.

#### **Scoring & Ranking; Batching Periods**

Applications will be scored and ranked during specified batching periods. Here are results from recent batching periods:

Batch #	Batching Period Date	Practice	Min. Score
18-12	8/20/2018	CP-2	60
18-12	8/20/2018	CP-21	27
18-12	8/20/2018	CP-23	12
18-12	8/20/2018	CP-23a	40

For scores from previous batching periods, please view this document.

August 20th, 2018 was the last batching period of the federal fiscal year and considered all four CP's. Additional batching periods for the new federal fiscal year will be announced once determined.

## Application Module: Add New App



Information Center Easement	Search Criteria		
Applications Application Search	Application Id	Easement Number	Search
User Preferences Administrator	Last Name	First Name	
	Township Name	Township	
	Range	Section	
	CRP Practice Code	Application Status	
	Search Results:		l
	No data to display		Add
			Edit
			\ \( \tau_{-11} \)
			View
			Delete

## Application Module: Add New App



Information Center Easement Applications

Application Search

User Preferences Administrator

**Application Id** -2

Fasement Number

Last Name Business

First Name

**Import File** 

Browse...

Import

To import an Excel Easement Application Import Template, click on the browse button to select your workbook, and then click the 'Import' button to import the workbook into the application.

#### Information Center Easement Applications

Application Search

User Preferences Administrator

Application Id -2

**Easement Number** 

Last Name Business

First Name

**Import File** 

\\edc1adminfs01\bwsr\Home\psherman\Desktop\RIM-AppEvalu

Import

To import an Excel Easement Application Import Template, click on the browse button to select your workbook, and then click the 'Import' button to import the workbook into the application.

### Easement Application Module





Application Search

<u>User Preferences</u> Administrator Application Id 2127072

Project Name EASEMENTS R US

SWCD Ottertail, West

Current State Received-Incomplete
Last Name/Business SHERM
Easement Number

Last Updated Date 05/10/2017 First Name

Imported File MNCREP\_EasApp\_QA\_v09\_CP2.xlsm

Import

☐ I attest that to the best of my knowledge, the information in this workbook is accurate, that it has been reviewed and discussed with the landowner, and that the landowner understands and acknowledges the financial obligations herein represented.

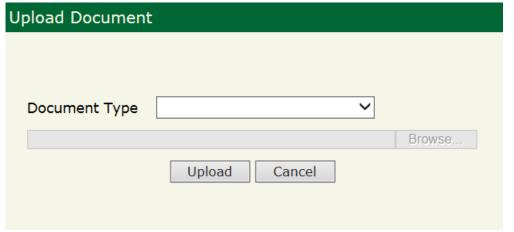
#### **Supporting Documents**

Document Type	File Name	Original File Name	Created	Updated	Add
Application	MNCREP_EasApp_QA_v09_CF	P2_2017 MNCREP EasApp QA v09 CP2.x	lsi 05/10/2017	05/10/2017	
					Delet
		Cul		/: Lla dua	Class
		Sub	mic	/ithdraw	Clos









Agreement Information Form
Air Photo and Map
Application-signed copy
CRP-1
Deed
Minimum Size Waiver
Ownership and Eligibility
Shapefile
W-9 IRS Form

## Application Module: Submit App



Information Center
Easement
Applications
Application Search

User Preferences
Administrator

Application Id 2127072

Project Name EASEMENTS R US

SWCD Ottertail, West

Current State Received-Incomplete

Last Name/Business SHERM

**Easement Number** 

Last Updated Date 05/10/2017

First Name

Imported File MNCREP\_EasApp\_QA\_v09\_CP2.xlsm

Import

☑ I attest that to the best of my knowledge, the information in this workbook is accurate, that it has been reviewed and discussed with the landowner, and that the landowner understands and acknowledges the financial obligations herein represented.

#### **Supporting Documents**

	Document Type ▲	File Name	Original File Name	Created	Updated
•	Agreement Information Form	QA_AgreementInfoForm_20170511_	QA AgreementInfoForm.docx	05/11/2017	05/11/2017
	Air Photo and Map	QA_AirPhoto_20170511_212234.pdf	QA_AirPhoto.pdf	05/11/2017	05/11/2017
	Application	MNCREP_EasApp_QA_v09_CP2_2017	MNCREP EasApp QA v09 CP	05/10/2017	05/10/2017
	Application-signed copy	QA_AppSigned_20170511_212246.p	QA_AppSigned.pdf	05/11/2017	05/11/2017
	Deed	QA_Deed_20170511_212257.pdf	QA Deed.pdf	05/11/2017	05/11/2017
	Shapefile	QA_Shapefile_20170511_212309.zip	QA_Shapefile.zip	05/11/2017	05/11/2017

Delete

Add

Submit

Withdraw

Close







- Three Batching Periods are planned
  - June 28<sup>th</sup> primarily for CP23/CP23a's and Re-enrolled CRP
  - July 26<sup>th</sup> All CP's
  - August 30<sup>th</sup> All CP's



# Outreach and Communication

## Efforts to Secure Additional MN CREP Funds



BWSR and federal, state, local and non-profit partners aggressively moved into 2018 to secure additional MN CREP applications and funding

- Approximately \$140 million of State RIM funds have been appropriated before the 2019 legislative session
- 2019 session awaiting Governor signature
  - \$17.25 million CREP specific



# Outreach Efforts to Secure Additional MN CREP Applications



#### Local MN CREP Outreach Ideas:

- Identify drowned out areas and other high priority areas in producer fields
- Work with producers to explain potential options, especially with excessive moisture levels, including MN CREP
- Re-enrolls
  - Low hanging fruit
  - MN CREP first batching period (June) should prioritize re-enrolls to ensure end of year processing can occur

# Outreach Efforts to Secure Additional MN CREP Applications



#### Local MN CREP Outreach Ideas:

- CP- 23 and CP-23a
  - MN CREP first batching period (ends June 28<sup>th</sup>) should prioritize wetland applications to ensure cultural resource reviews and engineering planning can occur before planned contract start date.





- MN CREP for SWCDs on the BWSR Website
  - Updated Frequently
  - News Releases
  - Fact Sheets
  - Marketing Templates
  - Desk Signage
  - Logos
  - Banners available for check out for use at local events contact Tabor Hoek,
     John Voz or Dusty Van Thuyne
  - Landowner Profiles





### MN CREP for SWCDs

- Continue to use magnetic MN CREP signs for vehicles contact RIM email if you need additional signs
- MN CREP hats for landowners who have approved CRP-1 and RIM Agreements





- Reporting
  - Document efforts
  - Report to Washington, funders and the public
  - We will continue to request information from local offices to voluntarily report – stay tuned for future guidance but continue to use the existing reporting on a monthly basis





Send Outreach/Information ideas and concerns to Mary Juhl at BWSR







- Three Batching Periods are planned
  - June 28<sup>th</sup> primarily for CP23/CP23a's and Re-enrolled CRP
  - July 26<sup>th</sup> All CP's
  - August 30<sup>th</sup> All CP's



- CREP Outreach and Title Insurance 101 training sessions to be held
  - Marshall June 11<sup>th</sup>
  - Mankato June 13<sup>th</sup>
  - Alexandria July 10<sup>th</sup>
  - Waite Park July 11<sup>th</sup>
- Outreach, Title, Application and Submittal items will be covered
- May 10<sup>th</sup> email from Dusty VanThuyne announcing registration
- Contact Dusty for more information



If you have additional questions feel free to send them to the RIM email box:

bwsr.rim@state.mn.us







- Three Batching Periods are planned
  - June 28<sup>th</sup> primarily for CP23/CP23a's and Re-enrolled CRP
  - July 26<sup>th</sup> All CP's
  - August 30<sup>th</sup> All CP's